

Highway Safety Improvement Program Data Driven Decisions

Tennessee Highway Safety Improvement Program 2013 Annual Report

Prepared by: TN

Disclaimer

Protection of Data from Discovery & Admission into Evidence

23 U.S.C. 148(h)(4) states "Notwithstanding any other provision of law, reports, surveys, schedules, lists, or data compiled or collected for any purpose relating to this section [HSIP], shall not be subject to discovery or admitted into evidence in a Federal or State court proceeding or considered for other purposes in any action for damages arising from any occurrence at a location identified or addressed in the reports, surveys, schedules, lists, or other data."

23 U.S.C. 409 states "Notwithstanding any other provision of law, reports, surveys, schedules, lists, or data compiled or collected for the purpose of identifying, evaluating, or planning the safety enhancement of potential accident sites, hazardous roadway conditions, or railway-highway crossings, pursuant to sections 130, 144, and 148 of this title or for the purpose of developing any highway safety construction improvement project which may be implemented utilizing Federal-aid highway funds shall not be subject to discovery or admitted into evidence in a Federal or State court proceeding or considered for other purposes in any action for damages arising from any occurrence at a location mentioned or addressed in such reports, surveys, schedules, lists, or data."

Table of Contents

Disclaimer	ii
Executive Summary	1
Introduction	2
Program Structure	2
Program Administration	2
Program Methodology	5
Progress in Implementing Projects	21
Funds Programmed	21
General Listing of Projects	24
Progress in Achieving Safety Performance Targets	Error! Bookmark not defined.
Overview of General Safety Trends	Error! Bookmark not defined.
Application of Special Rules	Error! Bookmark not defined.
Assessment of the Effectiveness of the Improvements (Program Evaluation	on)180
SHSP Emphasis Areas	Error! Bookmark not defined.
Groups of similar project types	Error! Bookmark not defined.
Systemic Treatments	Error! Bookmark not defined.
Glossary	

iv

Executive Summary

The Tennessee Highway Safety Improvement Program (HSIP) is managed by the Project Safety Office. The Project Safety Office consists of two units. The Safety Data Unit processes crash data and selects HSIP project locations. The Safety Project Unit manages project implementation logistics i.e. sets schedules for funding, meetings, site visits for Road Safety Audit Reviews (RSAR), etc. This report displays the initiation, selection process and evaluation process of infrastructure-related highway safety projects. The Tennessee Highway Safety Improvement Program (HSIP) consists of the following programs:

- Hazard Elimination Safety Program
- High Risk Rural Roads Program
- Road Safety Audit Review Program
- Local Roads Safety Initiative
- Crash Data Improvement Program
- Fatality Reduction Initiative
- Roadway Departure Action Plan
- Shoulder Widening Initiative
- Ramp Queue Program
- Intersection Action Plan
- Shoulder Widening Program*
- High Friction Surface Treatments Program*

Introduction

The Highway Safety Improvement Program (HSIP) is a core Federal-aid program with the purpose of achieving a significant reduction in fatalities and serious injuries on all public roads. As per 23 U.S.C. 148(h) and 23 CFR 924.15, States are required to report annually on the progress being made to advance HSIP implementation and evaluation efforts. The format of this report is consistent with the HSIP MAP-21 Reporting Guidance dated February 13, 2013 and consists of four sections: program structure, progress in implementing HSIP projects, progress in achieving safety performance targets, and assessment of the effectiveness of the improvements.

Program Structure

Program Administration

How are Highway Safety Improvement Program funds allocated in a State?

Central

District

Other

Describe how local roads are addressed as part of Highway Safety Improvement Program.

The Local Road Safety initiative was developed for counties with the highest number of fatal and incapacitating injury crashes per mile of local roads from the available data provided by the Tennessee Department of Safety (TDOS) and TDOT. A list was generated by the Tennessee Department of Safety (TDOS) ranking counties not wholly located in an MPO based on serious injuries and fatalities per mile of county roads. This ranked list is used to select counties to implement improvements. As of August 2012, TDOT began to input crash data into Tennessee Roadway Information Management System (TRIMS). The Safety Data Office uses a consultant to assist in the review of statewide local traffic crash reports, organize electronic crash reports by date, review crash location and roadway classifications and enter the reports into the Tennessee Roadway Information Management System (TRIMS).

Identify which internal partners are involved with Highway Safety Improvement Program planning.

Design
Planning
Maintenance
Operations
Governors Highway Safety Office
Other: Other-Traffic engineers

Briefly describe coordination with internal partners.

The TDOT Project Safety Office collects and processes crash data, identifies projects and organizes Road Safety Audit Reviews (RSARs) for those projects. The TDOT Environmental Division provides environmental clearance documents. In the event that a project needs to be designed, the TDOT Design Division develops construction plans and provides guidance on No-Plans Contracts. The Design Division is also part of the RSA team that provides ideas and concepts during the site visit.

TDOT Traffic engineers, both from the headquarters office and the regional office, participate on RSARs and provide guidance, concepts, ideas and history on projects. They also ensure that the correct representative attends from the local government. The TDOT Regional Construction Divisions provides

additional guidance on right of way needs. The TDOT Maintenance Division maintains safety projects after completion.

Identify which external partners are involved with Highway Safety Improvement Program planning.

Metropolitan Planning Organizations

Governors Highway Safety Office

Local Government Association

Other: Other-Tennessee Department of Safety is an integral part of the program. Also Rural Planning Organizations (RPO) and local governments.

Identify any program administration practices used to implement the HSIP that have changed since the last reporting period.

Multi-disciplinary HSIP steering committee

Other: Other-None

Describe any other aspects of Highway Safety Improvement Program Administration on which you would like to elaborate.

Tennessee has several noteworthy practices:

1. The Road Safety Audit report is written with enough detail that the report itself is used as the construction plans when the project is bid out for contract. These are called "no plans contracts".

2. Several safety projects are bundled together and let as one safety project. This allows TDOT to award several projects for construction at one time and receive better bid prices on the safety projects.

3. The Project Safety Office and the Environmental Division developed a Memorandum of Understanding to expedite environmental clearance on safety projects.

4. The Local Roads Safety Initiative targets safety projects on local roads in rural counties that have limited access to resources, only counties, or sections of counties, not represented by a MPO. The entire project, from road safety audit review to construction, is completed by TDOT.

5. Since 2008, HSIP funds have been used on safety improvements for resurfacing projects. Safety improvements include rumble strips/stripes, guardrail, shoulder widening, and the use of the Safety Edge.

6. In order to identify crash data on local roads, TDOT updated the Tennessee Roadway Identification Management System (TRIMS) to include local roadway data elements. This project was completed in April 2012.

7. In 2013, TDOT received a National Roadway Safety Award in the Infrastructure Category for J-Turn Intersections.

Program Methodology

Select the programs that are administered under the HSIP.

Median Barrier	Intersection	Safe Corridor
Horizontal Curve	Bicycle Safety	Rural State Highways
Skid Hazard	Crash Data	Red Light Running Prevention
Roadway Departure	Low-Cost Spot Improvements	Sign Replacement And Improvement
⊠Local Safety	Pedestrian Safety	Right Angle Crash
Left Turn Crash	Shoulder Improvement	Segments

Other: Other-High Risk Rural Road (HRRR)

Other: Other-Ramp Queue

Other: Other-Hazard Elimination Safety Program (HESP)

Program:	Intersection		
Date of Program Methodology:	1/1/2005		
What data types were used in the program methodology?			
Crashes	Exposure	Roadway	
All crashes	Traffic	Median width	
Fatal crashes only	⊠Volume	Horizontal curvature	
Fatal and serious injury crashes only	Population	Functional classification	
Other	Lane miles	Roadside features	
	Other	Other	

What project identification methodology was used for this program?

Crash frequency

Expected crash frequency with EB adjustment

Equivalent property damage only (EPDO Crash frequency)

EPDO crash frequency with EB adjustment

Relative severity index

Crash rate

Critical rate

Level of service of safety (LOSS)

Excess expected crash frequency using SPFs

Excess expected crash frequency with the EB adjustment

Excess expected crash frequency using method of moments

Probability of specific crash types

Excess proportions of specific crash types

Other

Are local roads (non-state owned and operated) included or addressed in this program?

Yes

No

If yes, are local road projects identified using the same methodology as state roads?

Yes

No

How are highway safety improvement projects advanced for implementation?

Competitive application process

selection committee

Other

Other-The projects are developed for all locations that meet the criteria for the program.

Select the processes used to prioritize projects for implementation. For the methods selected, indicate the relative importance of each process in project prioritization. Enter either the weights or numerical

rankings. If weights are entered, the sum must equal 100. If ranks are entered, indicate ties by giving both processes the same rank and skip the next highest rank (as an example: 1, 2, 2, 4).

Relative Weight in Scoring

Rank of Priority Consideration

Ranking based on B/C

Available funding

Incremental B/C

Ranking based on net benefit

Cost Effectiveness

Ranking based on severity.

Program: Roadway Departure

Date of Program Methodology: 5/1/2010

What data types were used in the program methodology?

Crashes	Exposure	Roadway
All crashes	Traffic	Median width
Fatal crashes only	Volume	Horizontal curvature
Fatal and serious injury crashes only	Population	Functional classification
Other	Lane miles	Roadside features
	Other	Other-Roadway Departure Crashes.

Crash frequency

Expected crash frequency with EB adjustment

Equivalent property damage only (EPDO Crash frequency)

EPDO crash frequency with EB adjustment

Relative severity index

Crash rate

Critical rate

Level of service of safety (LOSS)

Excess expected crash frequency using SPFs

Excess expected crash frequency with the EB adjustment

Excess expected crash frequency using method of moments

Probability of specific crash types

Excess proportions of specific crash types

Other

Are local roads (non-state owned and operated) included or addressed in this program?

Yes

No

If yes, are local road projects identified using the same methodology as state roads?

Yes

No

How are highway safety improvement projects advanced for implementation?

Competitive application process

selection committee

Other-The projects are developed for all locations that meet the criteria for the program.

Select the processes used to prioritize projects for implementation. For the methods selected, indicate the relative importance of each process in project prioritization. Enter either the weights or numerical rankings. If weights are entered, the sum must equal 100. If ranks are entered, indicate ties by giving both processes the same rank and skip the next highest rank (as an example: 1, 2, 2, 4).

Relative Weight in Scoring

Rank of Priority Consideration

Ranking based on B/C

Available funding

Incremental B/C

Ranking based on net benefit

Cost Effectiveness

Ranking based on severity 1

Program:	Local Safety
Date of Program Methodology:	2/28/2010

What data types were used in the program methodology?

Crashes

Exposure

Roadway

	ll crashes	5
--	------------	---

Traffic

Median width

2013 Tennessee	Highway Safety Improvement Program	
Fatal crashes only	Volume	Horizontal curvature
Fatal and serious injury crashes only	Population	Functional classification
Other	Lane miles	Roadside features
	Other	Other

What project identification methodology was used for this program?

Crash frequency
Expected crash frequency with EB adjustment
Equivalent property damage only (EPDO Crash frequency)
EPDO crash frequency with EB adjustment
Relative severity index
Crash rate
Critical rate
Level of service of safety (LOSS)
Excess expected crash frequency using SPFs
Excess expected crash frequency with the EB adjustment
Excess expected crash frequency using method of moments
Probability of specific crash types
Excess proportions of specific crash types
Other

Are local roads (non-state owned and operated) included or addressed in this program?

Yes

No

If yes, are local road projects identified using the same methodology as state roads?

Yes

No

How are highway safety improvement projects advanced for implementation?

Competitive application process

selection committee

Other-The projects are developed for all locations that meet the criteria for the program.

Select the processes used to prioritize projects for implementation. For the methods selected, indicate the relative importance of each process in project prioritization. Enter either the weights or numerical rankings. If weights are entered, the sum must equal 100. If ranks are entered, indicate ties by giving both processes the same rank and skip the next highest rank (as an example: 1, 2, 2, 4).

Relative Weight in Scoring

Rank of Priority Consideration

Ranking based on B/C

Available funding

Incremental B/C

Ranking based on net benefit

Cost Effectiveness

Based on severity 1

Program:

Other-High Risk Rural Road (HRRR)

Date of Program Methodology: 4/17/2013

What data types were used in the program methodology?

Crashes	Exposure	Roadway
All crashes	Traffic	Median width
Fatal crashes only	Volume	Horizontal curvature
Fatal and serious injury crashes only	Population	Functional classification
Other	Lane miles	Roadside features
	Other	Other

What project identification methodology was used for this program?

Crash frequency

Expected crash frequency with EB adjustment

Equivalent property damage only (EPDO Crash frequency)

EPDO crash frequency with EB adjustment

Relative severity index

Crash rate

Critical rate

Level of service of safety (LOSS)

Excess expected crash frequency using SPFs

Excess expected crash frequency with the EB adjustment

Excess expected crash frequency using method of moments

Probability of specific crash types

Excess proportions of specific crash types

Other

Are local roads (non-state owned and operated) included or addressed in this program?

Yes

No

If yes, are local road projects identified using the same methodology as state roads?

Yes

No

How are highway safety improvement projects advanced for implementation?

Competitive application process

selection committee

 \square Other-The projects are developed for all locations that meet the criteria for the program.

Select the processes used to prioritize projects for implementation. For the methods selected, indicate the relative importance of each process in project prioritization. Enter either the weights or numerical rankings. If weights are entered, the sum must equal 100. If ranks are entered, indicate ties by giving both processes the same rank and skip the next highest rank (as an example: 1, 2, 2, 4).

Relative Weight in Scoring

Rank of Priority Consideration

Ranking based on B/C

Available funding

Incremental B/C

Ranking based on net benefit

Cost Effectiveness

Ranking based on severity 1			
Program:	Other-Ramp Queue		
Date of Program Methodology:	11/1/2008		
What data types were used in th	e program methodology?		
Crashes	Exposure	Roadway	
All crashes	Traffic	Median width	
Fatal crashes only	Volume	Horizontal curvature	
Fatal and serious injury crashes only	Population	Functional classification	
Other	Lane miles	Roadside features	
	Other	Other-The intent of this program is to identify locations where exit ramp storage extends onto the mainline traveled way.	
What project identification methodology was used for this program?			
Crash frequency			
Expected crash frequency with EB adjustment			
Equivalent property damage only (EPDO Crash frequency)			
EPDO crash frequency with EB adjustment			
Relative severity index			

Crash rate

Critical rate

 \square Level of service of safety (LOSS)

Excess expected crash frequency using SPFs

Excess expected crash frequency with the EB adjustment

Excess expected crash frequency using method of moments

Probability of specific crash types

Excess proportions of specific crash types

Other

Are local roads (non-state owned and operated) included or addressed in this program?

⊠Yes

No

If yes, are local road projects identified using the same methodology as state roads?

Yes

No

If no, describe the methodology used to identify local road projects as part of this program.

Projects in the Ramp Queue program are located on interstate exit ramps.

How are highway safety improvement projects advanced for implementation?

Competitive application process

Selection committee

Other

Select the processes used to prioritize projects for implementation. For the methods selected, indicate the relative importance of each process in project prioritization. Enter either the weights or numerical rankings. If weights are entered, the sum must equal 100. If ranks are entered, indicate ties by giving both processes the same rank and skip the next highest rank (as an example: 1, 2, 2, 4).

Relative Weight in Scoring

Rank of Priority Consideration

Ranking based on B/C

Available funding

Incremental B/C

Ranking based on net benefit

Cost Effectiveness

Ramp queue projects are initiated when the ramp queue problem is identified.

1

Program:

Other-Hazard Elimination Safety Program (HESP)

Date of Program Methodology: 4/17/2013

What data types were used in the program methodology?

Crashes	Exposure	Roadway
All crashes	Traffic	Median width
Fatal crashes only	Volume	Horizontal curvature
Fatal and serious injury crashes only	Population	Functional classification
Other	Lane miles	Roadside features
	Other	Other

What project identification methodology was used for this program?

Crash frequency

Expected crash frequency with EB adjustment

Equivalent property damage only (EPDO Crash frequency)

EPDO crash frequency with EB adjustment

Relative severity index

Crash rate

Critical rate

Level of service of safety (LOSS)

Excess expected crash frequency using SPFs

Excess expected crash frequency with the EB adjustment

Excess expected crash frequency using method of moments

Probability of specific crash types

Excess proportions of specific crash types

Other

Are local roads (non-state owned and operated) included or addressed in this program?

Yes

No

If yes, are local road projects identified using the same methodology as state roads?

Yes

No

How are highway safety improvement projects advanced for implementation?

Competitive application process

selection committee

Other-The projects are developed for all locations that meet the criteria for the program.

Select the processes used to prioritize projects for implementation. For the methods selected, indicate the relative importance of each process in project prioritization. Enter either the weights or numerical rankings. If weights are entered, the sum must equal 100. If ranks are entered, indicate ties by giving both processes the same rank and skip the next highest rank (as an example: 1, 2, 2, 4).

Relative Weight in Scoring

Rank of Priority Consideration

Ranking based on B/C

Available funding

Incremental B/C

Ranking based on net benefit

Cost Effectiveness

Ranking based on severity 1

What proportion of highway safety improvement program funds address systemic improvements?

4

Highway safety improvment program funds are used to address which of the following systemic improvments?

Cable Median Barriers	
-----------------------	--

Rumble Strips

Traffic Control Device Rehabilitation

Pavement/Shoulder Widening

⊠Install/Improve Signing	⊠Install/Improve Pavement Marking and/or Delineation
Upgrade Guard Rails	Clear Zone Improvements
Safety Edge	Install/Improve Lighting
Add/Upgrade/Modify/Remove Traffic Signal	Other

What process is used to identify potential countermeasures?

Engineering Study

Road Safety Assessment

Other: Other-Road Safety audit Review

Identify any program methodology practices used to implement the HSIP that have changed since the last reporting period.

Highway Safety Manual

Road Safety audits

Systemic Approach

Other: Other-None

Describe any other aspects of the Highway Safety Improvement Program methodology on which you would like to elaborate.

None

Progress in Implementing Projects

Funds Programmed

Reporting period for Highway Safety Improvement Program funding.

Calendar Year

State Fiscal Year

Federal Fiscal Year

Enter the programmed and obligated funding for each applicable funding category.

Funding Category	Programmed*		Obligated				
HSIP (Section 148)	116391266	74 %	44618415	73 %			
HRRRP (SAFETEA-LU)	2480780	2 %	2243883	4 %			
HRRR Special Rule	0	0 %	0	0 %			
Penalty Transfer - Section 154	25386291	16 %	6114174	10 %			
Penalty Transfer – Section 164	0	0 %	0	0 %			
Incentive Grants - Section 163	0	0 %	0	0 %			

Incentive Grants (Section 406)	0	0 %	0	0 %
Other Federal-aid Funds (i.e. STP, NHPP)	8327763	5 %	3408989	6 %
State and Local Funds	4411032	3 %	4411032	7 %
Totals	156997132	100%	60796493	100%

How much funding is programmed to local (non-state owned and maintained) safety projects?

\$6,867,724.00

How much funding is obligated to local safety projects?

\$6,867,724.00

How much funding is programmed to non-infrastructure safety projects?

\$247,269.00

How much funding is obligated to non-infrastructure safety projects?

\$247,269.00

How much funding was transferred in to the HSIP from other core program areas during the reporting period?

\$0.00

How much funding was transferred out of the HSIP to other core program areas during the reporting period?

\$0.00

Discuss impediments to obligating Highway Safety Improvement Program funds and plans to overcome this in the future.

None

Describe any other aspects of the general Highway Safety Improvement Program implementation progress on which you would like to elaborate.

None

General Listing of Projects

List each highway safety improvement project obligated during the reporting period.

Project	Improvement Category	Outp ut	HSIP Cost	Total Cost	Fundin g	Function al	AAD T	Spe ed	Roadw ay	Relationshi	p to SHSP
		ut	CUSI		g Catego ry	classifica tion		Eu	owners hip	Emphasis Area	Strategy
Anderson Co, SR 116	Roadway Roadway - other	8.98 Mile s	488.06	488.06	HSIP (Sectio n 148)	Rural Minor Collector	470	0	State Highwa Y Agency	Minimizin g the conseque nces of leaving the road	Road Safety Audit
Anderson Co, SR 116	Roadway Roadway - other	10.4 9 Mile s	18000	20000	HSIP (Sectio n 148)	Rural Minor Collector	403	45	State Highwa Y Agency	Minimizin g the conseque nces of leaving the road	Road Safety Audit
Anderson Co, SR 170	Alignment Vertical alignment or elevation change	0.11 Mile s	106626 .59	118473 .98	HSIP (Sectio n 148)	Rural Major Collector	3135	50	State Highwa Y Agency	Improving the design and operation of highway	Road Safety Audit

Anderson Co, SR 9	Roadway Roadway - other	6.63 Mile s	3115.8 2	3115.8 2	HSIP (Sectio n 148)	Rural Major Collector	9560	55	State Highwa Y Agency	intersecti ons Minimizin g the conseque nces of leaving the road	Road Safety Audit
Anderson Co, SR 61	Roadway Roadway - other	2.1 Mile s	109800	122000	HSIP (Sectio n 148)	Rural Major Collector	2114 0	45	State Highwa Y Agency	Minimizin g the conseque nces of leaving the road	Road Safety Audit
Anderson,Kn ox, SR-170	Roadway Roadway - other	8.95 Mile s	18000	20000	HSIP (Sectio n 148)	Rural Major Collector	3010	45	State Highwa Y Agency	Minimizin g the conseque nces of leaving the road	Road Safety Audit
Bedford Co,	Roadway Roadway - other	0 Mile s	4500	5000	HSIP (Sectio n 148)	Rural Local Road or Street	0	0	County Highwa y Agency	Minimizin g the conseque nces of leaving the road	Local Roads initiative Program

2013 Tennessee Highway Safety Improvement Program

Bedford Co	Roadway Roadway - other	0 Mile s	167.53	415.42	HSIP (Sectio n 148)	Urban Local Road or Street	2650	30	County Highwa y Agency	Minimizin g the conseque nces of leaving the road	Road Safety Audit
Bedford Co, SR 130	Roadway Roadway - other	4.46 Mile s	60000	60000	HSIP (Sectio n 148)	Rural Major Collector	1060	55	State Highwa Y Agency	Minimizin g the conseque nces of leaving the road	Road Safety Audit
Bedford Co, SR 276	Roadway Roadway - other	3.23 Mile s	7310.1 5	7310.1 5	HSIP (Sectio n 148)	Rural Major Collector	570	50	State Highwa Y Agency	Minimizin g the conseque nces of leaving the road	Road Safety Audit
Bedford Co, SR 10	Roadway Roadway - other	5.2 Mile s	85003	94448	HSIP (Sectio n 148)	Rural Principal Arterial - Other	1753 0	50	State Highwa Y Agency	Minimizin g the conseque nces of leaving the road	Road Safety Audit
Bedford Co, SR 16	Roadway Roadway - other	10.4 1 Mile	23496. 13	26106. 37	HSIP (Sectio	Rural Minor	3410	55	State Highwa Y	Minimizin g the conseque	Road Safety Audit

		S			n 148)	Arterial			Agency	nces of leaving the road	
Bedford Co, SR 64	Roadway Roadway - other	8.06 Mile s	58375. 27	58375. 27	HSIP (Sectio n 148)	Rural Minor Arterial	1730	55	State Highwa Y Agency	Minimizin g the conseque nces of leaving the road	Road Safety Audit
Benton Co	Roadway Roadway - other	0 Mile s	45000	50000	HSIP (Sectio n 148)	Rural Local Road or Street	0	0	County Highwa Y Agency	Minimizin g the conseque nces of leaving the road	Local Roads initiative Program
Benton Co, SR 69	Roadway Roadway - other	4.71 Mile s	54000	60000	HSIP (Sectio n 148)	Rural Principal Arterial - Other	5190	55	State Highwa Y Agency	Minimizin g the conseque nces of leaving the road	Road Safety Audit
Benton Co, SR 69A	Roadway Roadway - other	7.22 Mile s	124063	137847	HSIP (Sectio n 148)	Rural Principal Arterial - Other	5030	55	State Highwa Y Agency	Minimizin g the conseque nces of leaving	Road Safety Audit

										the road	
Benton Co, I- 40	Roadway Roadway - other	1 Mile s	288258	320286	HSIP (Sectio n 148)	Rural Principal Arterial - Interstat e	3130 0	70	State Highwa Y Agency	Minimizin g the conseque nces of leaving the road	Road Safety Audit
Benton Co, SR 69A	Roadway Roadway - other	7.28 Mile s	5304.6 1	5304.6 1	HSIP (Sectio n 148)	Rural Principal Arterial - Other	5190	55	State Highwa Y Agency	Minimizin g the conseque nces of leaving the road	Road Safety Audit
Bledsoe Co, SR 101	Roadway Roadway - other	4.54 Mile s	49000	49000	HSIP (Sectio n 148)	Rural Major Collector	4530	55	State Highwa Y Agency	Minimizin g the conseque nces of leaving the road	Road Safety Audit
Blount Co, SR 33	Interchange design Interchange design - other	0.57 Mile s	18000	20000	HSIP (Sectio n 148)	Urban Minor Arterial	1213 0	55	State Highwa y Agency	Minimizin g the conseque nces of leaving the road	Road Safety Audit

2013 Tennessee Highway Safety Improvement Program

Blount Co, SR 33	Intersection traffic control Intersection signing - add basic advance warning	0 Mile s	18000	20000	HSIP (Sectio n 148)	Urban Minor Arterial	1213 0	55	State Highwa y Agency	Minimizin g the conseque nces of leaving the road	Road Safety Audit
Blount Co, SR 334	Roadway Roadway - other	0.05 Mile s	210150	233500	HSIP (Sectio n 148)	Urban Minor Arterial	8190	45	State Highwa Y Agency	Minimizin g the conseque nces of leaving the road	Road Safety Audit
Bradley Co	Roadway Roadway - other	0 Mile s	211480	211480	HSIP (Sectio n 148)	Rural Local Road or Street	0	0	County Highwa y Agency	Minimizin g the conseque nces of leaving the road	Local Roads initiative Program
Bradley Co, SR 2	Roadway Roadway - other	6.29 Mile s	120000	120000	HSIP (Sectio n 148)	Rural Minor Arterial	5150	55	State Highwa y Agency	Minimizin g the conseque nces of leaving the road	Road Safety Audit
Bradley Co, SR 306	Roadway Roadway - other	5.53 Mile	60000	60000	HSIP (Sectio	Rural Major	1680	45	State Highwa Y	Minimizin g the conseque	Road Safety Audit

		S			n 148)	Collector			Agency	nces of leaving the road	
Bradley Co, SR 60	Roadway Roadway - other	3.7 Mile s	268000	268000	HSIP (Sectio n 148)	Urban Minor Arterial	2324 0	55	State Highwa y Agency	Minimizin g the conseque nces of leaving the road	Road Safety Audit
Bradley Co, I-75	Roadway Roadway - other	0 Mile s	260.4	260.4	HSIP (Sectio n 148)	Rural Principal Arterial - Interstat e	5957 0	70	State Highwa Y Agency	Minimizin g the conseque nces of leaving the road	Road Safety Audit
Campbell Co,	Roadway Roadway - other	0 Mile s	18000	20000	HSIP (Sectio n 148)	Rural Local Road or Street	0	0	County Highwa Y Agency	Minimizin g the conseque nces of leaving the road	Road Safety Audit
Campbell Co, SR 297	Roadway Roadway - other	1.73 Mile s	9500	9500	HSIP (Sectio n 148)	Rural Major Collector	3600	30	State Highwa Y Agency	Minimizin g the conseque nces of leaving	Road Safety Audit

										the road	
Cannon Co, SR 1	Roadway Roadway - other	3.65 Mile s	53000	53000	HSIP (Sectio n 148)	Rural Principal Arterial - Other	5120	55	State Highwa Y Agency	Minimizin g the conseque nces of leaving the road	Road Safety Audit
Cannon Co, SR 281	Roadway Roadway - other	4.18 Mile s	51000	51000	HSIP (Sectio n 148)	Rural Major Collector	660	45	State Highwa Y Agency	Minimizin g the conseque nces of leaving the road	Road Safety Audit
Cannon Co, SR 64	Roadway Roadway - other	2.86 Mile s	77000	77000	HSIP (Sectio n 148)	Rural Major Collector	370	45	State Highwa Y Agency	Minimizin g the conseque nces of leaving the road	Road Safety Audit
Cannon Co, SR 53	Roadway Roadway - other	9 Mile s	94537	94537	HSIP (Sectio n 148)	Rural Minor Arterial	2410	55	State Highwa y Agency	Minimizin g the conseque nces of leaving the road	Road Safety Audit

2013 Tennessee

Highway Safety	Improvement Program
----------------	---------------------

Carroll Co, SR 114	Roadway Roadway - other	6.59 Mile s	69300	69300	HSIP (Sectio n 148)	Rural Major Collector	100	45	State Highwa Y Agency	Minimizin g the conseque nces of leaving the road	Road Safety Audit
Carroll Co, SR 22	Roadway Roadway - other	4.42 Mile s	125000	125000	HSIP (Sectio n 148)	Rural Principal Arterial - Other	5110	55	State Highwa y Agency	Minimizin g the conseque nces of leaving the road	Road Safety Audit
Carroll Co, SR 424	Roadway Roadway - other	4.7 Mile s	56700	56700	HSIP (Sectio n 148)	Rural Major Collector	490	45	State Highwa Y Agency	Minimizin g the conseque nces of leaving the road	Road Safety Audit
Carroll Co	Roadway Roadway - other	0 Mile s	45000	50000	HSIP (Sectio n 148)	Urban Local Road or Street	0	0	County Highwa Y Agency	Minimizin g the conseque nces of leaving the road	Local Roads initiative Program
Carroll Co, SR 1	Roadway Roadway - other	9.55 Mile	15714. 72	15714. 72	HSIP (Sectio	Rural Minor	3250	45	State Highwa Y	Minimizin g the conseque	Road Safety Audit

		S			n 148)	Arterial			Agency	nces of leaving the road	
Carter Co	Roadway Roadway - other	0 Mile s	155951	155951	HSIP (Sectio n 148)	Rural Local Road or Street	0	0	County Highwa y Agency	Minimizin g the conseque nces of leaving the road	Local Roads initiative Program
Carter Co,	Roadway Roadway - other	0.1 Mile s	18000	20000	HSIP (Sectio n 148)	Rural Local Road or Street	0	0	County Highwa Y Agency	Minimizin g the conseque nces of leaving the road	Road Safety Audit
Carter/Johns on SR 159	Roadway Roadway - other	4.73 Mile s	3399	3399	HSIP (Sectio n 148)	Rural Principal Arterial - Other	1150	55	State Highwa Y Agency	Minimizin g the conseque nces of leaving the road	Road Safety Audit
Cheatham Co	Roadway Roadway - other	0 Mile s	193262	193262	HSIP (Sectio n 148)	Rural Local Road or Street	0	0	County Highwa Y Agency	Minimizin g the conseque nces of leaving	Local Roads initiative Program

										the road	
Cheatham Co, SR 12	Roadway Roadway - other	5.85 Mile s	34735. 79	34735. 79	HSIP (Sectio n 148)	Rural Minor Arterial	1158 0	55	State Highwa y Agency	Minimizin g the conseque nces of leaving the road	Road Safety Audit
Cheatham Co, SR 49	Roadway Roadway - other	5.55 Mile s	13836	13836	HSIP (Sectio n 148)	Rural Minor Arterial	2540	50	State Highwa Y Agency	Minimizin g the conseque nces of leaving the road	Road Safety Audit
Cheatham Co	Roadway Roadway - other	12.7 1 Mile s	18000	20000	HSIP (Sectio n 148)	Rural Local Road or Street	0	0	County Highwa Y Agency	Minimizin g the conseque nces of leaving the road	Road Safety Audit
Cheatham Co, SR 249	Roadway Roadway - other	5.09 Mile s	45579	45579	HSIP (Sectio n 148)	Rural Major Collector	2420	50	State Highwa y Agency	Minimizin g the conseque nces of leaving the road	Road Safety Audit

Chester Co, SR 100	Roadway Roadway - other	2.47 Mile s	34700	34700	HSIP (Sectio n 148)	Rural Minor Arterial	2960	45	State Highwa y Agency	Minimizin g the conseque nces of leaving the road	Road Safety Audit
Chester Co, SR 365	Roadway Roadway - other	0.71 Mile s	30500	30500	HSIP (Sectio n 148)	Other	4630	30	State Highwa Y Agency	Minimizin g the conseque nces of leaving the road	Road Safety Audit
Claiborne Co, SR 33	Roadway Roadway - other	0.66 Mile s	18000	20000	HSIP (Sectio n 148)	Rural Minor Arterial	1568 0	35	State Highwa Y Agency	Minimizin g the conseque nces of leaving the road	Road Safety Audit
Claiborne Co, SR 33	Roadway Roadway - other	9.64 Mile s	15600	15600	HSIP (Sectio n 148)	Rural Minor Arterial	1170	45	State Highwa Y Agency	Minimizin g the conseque nces of leaving the road	Road Safety Audit
Claiborne Co, SR 345	Roadway Roadway - other	8.51 Mile	26200	26200	HSIP (Sectio	Rural Major	1330	45	State Highwa Y	Minimizin g the conseque	Road Safety Audit

		S			n 148)	Collector			Agency	nces of leaving the road	
Claiborne Co, SR 63	Roadway Roadway - other	9.53 Mile s	46750	46750	HSIP (Sectio n 148)	Rural Major Collector	370	45	State Highwa y Agency	Minimizin g the conseque nces of leaving the road	Road Safety Audit
Claiborne Co, SR 32	Roadway Roadway - other	3.96 Mile s	52200	58000	HSIP (Sectio n 148)	Rural Principal Arterial - Other	1624 0	55	State Highwa Y Agency	Minimizin g the conseque nces of leaving the road	Road Safety Audit
Clay Co, SR 53	Roadway Roadway - other	2.73 Mile s	7250	7250	HSIP (Sectio n 148)	Rural Minor Arterial	1030	45	State Highwa Y Agency	Minimizin g the conseque nces of leaving the road	Road Safety Audit
Cocke Co	Roadway Roadway - other	0 Mile s	279850	280500	HSIP (Sectio n 148)	Rural Local Road or Street	0	0	County Highwa Y Agency	Minimizin g the conseque nces of leaving	Local Roads initiative Program

										the road	
Cocke Co, SR 32	Roadway Roadway - other	7.6 Mile s	3218.2	3218.2	HSIP (Sectio n 148)	Rural Major Collector	90	30	State Highwa Y Agency	Minimizin g the conseque nces of leaving the road	Road Safety Audit
Cocke Co, SR 9	Roadway Roadway - other	0.09 Mile s	566969	629966	HSIP (Sectio n 148)	Urban Principal Arterial - Other	5140	20	State Highwa Y Agency	Minimizin g the conseque nces of leaving the road	Road Safety Audit
Cocke Co, SR 32	Roadway Roadway - other	4.73 Mile s	5451.2 1	5451.2 1	HSIP (Sectio n 148)	Rural Minor Arterial	7100	45	State Highwa Y Agency	Minimizin g the conseque nces of leaving the road	Road Safety Audit
Coffee Co	Roadway Roadway - other	6.56 Mile s	104428	104428	HSIP (Sectio n 148)	Rural Local Road or Street	0	0	County Highwa y Agency	Minimizin g the conseque nces of leaving the road	Road Safety Audit

Coffee Co, SR 280	Roadway Roadway - other	4.71 Mile s	54868	54868	HSIP (Sectio n 148)	Rural Major Collector	1660	45	State Highwa Y Agency	Minimizin g the conseque nces of leaving the road	Road Safety Audit
Coffee Co	Roadway Roadway - other	0 Mile s	245238	245238	HSIP (Sectio n 148)	Rural Local Road or Street	0	0	County Highwa y Agency	Minimizin g the conseque nces of leaving the road	Local Roads initiative Program
Coffee Co, SR 64	Roadway Roadway - other	6.33 Mile s	105000	105000	HSIP (Sectio n 148)	Rural Major Collector	810	45	State Highwa y Agency	Minimizin g the conseque nces of leaving the road	Road Safety Audit
Coffee Co, SR 55	Roadway Roadway - other	5.28 Mile s	103079	103079	HSIP (Sectio n 148)	Rural Principal Arterial - Other	8390	45	State Highwa Y Agency	Minimizin g the conseque nces of leaving the road	Road Safety Audit
Crockett Co	Roadway Roadway - other	0 Mile	36000	40000	HSIP (Sectio	Rural Local Road or	0	0	County Highwa Y	Minimizin g the conseque	Local Roads initiative

		S			n 148)	Street			Agency	nces of leaving the road	Program
Crockett Co, SR 188	Roadway Roadway - other	12.0 1 Mile s	1350.0 1	1350.0 1	HSIP (Sectio n 148)	Rural Major Collector	630	45	State Highwa Y Agency	Minimizin g the conseque nces of leaving the road	Road Safety Audit
Crockett Co, SR 54	Roadway Roadway - other	4.4 Mile s	2836.8 9	2836.8 9	HSIP (Sectio n 148)	Rural Major Collector	1250	55	State Highwa Y Agency	Minimizin g the conseque nces of leaving the road	Road Safety Audit
Crockett Co, SR 20	Roadway Roadway - other	8.39 Mile s	329223	329223	HSIP (Sectio n 148)	Rural Principal Arterial - Other	9020	65	State Highwa Y Agency	Minimizin g the conseque nces of leaving the road	Road Safety Audit
Cumberland Co	Roadway Roadway - other	2.78 Mile s	68000	68000	HSIP (Sectio n 148)	Rural Local Road or Street	0	0	County Highwa Y Agency	Minimizin g the conseque nces of leaving	Road Safety Audit

										the road	
Cumberland Co, SR 1	Roadway Roadway - other	3.51 Mile s	57000	57000	HSIP (Sectio n 148)	Rural Minor Arterial	5890	45	State Highwa Y Agency	Minimizin g the conseque nces of leaving the road	Road Safety Audit
Cumberland Co, SR298	Roadway Roadway - other	5.53 Mile s	3107.7 3	3107.7 3	HSIP (Sectio n 148)	Rural Major Collector	690	45	State Highwa Y Agency	Minimizin g the conseque nces of leaving the road	Road Safety Audit
Davidson Co, SR 1	Roadway Roadway - other	4.44 Mile s	152314	169238	HSIP (Sectio n 148)	Urban Principal Arterial - Other	2383 0	50	State Highwa Y Agency	Minimizin g the conseque nces of leaving the road	Road Safety Audit
Davidson Co, SR 106	Roadway Roadway - other	3.21 Mile s	9414.6	10461. 22	HSIP (Sectio n 148)	Urban Principal Arterial - Other	1272 0	45	State Highwa y Agency	Minimizin g the conseque nces of leaving the road	Road Safety Audit

Davidson Co,	Roadway Roadway -	0.01	195815	217572	HSIP	Urban	2191	55	State	Minimizin	Road Safety
SR 106	other	Mile s	199813	21/3/2	(Sectio n 148)	Minor Arterial	0		Highwa y Agency	g the conseque nces of leaving the road	Audit
Davidson Co, SR 171	Roadway Roadway - other	6.21 Mile s	36617	40685	HSIP (Sectio n 148)	Urban Minor Arterial	8450	50	State Highwa y Agency	Minimizin g the conseque nces of leaving the road	Road Safety Audit
Davidson Co	Access management Access management - other	0 Mile s	12917. 07	14352. 3	HSIP (Sectio n 148)	Other	0	0		Minimizin g the conseque nces of leaving the road	Road Safety Audit
Davidson Co, I 24	Roadway Roadway - other	1.39 Mile s	18000	20000	HSIP (Sectio n 148)	Urban Principal Arterial - Interstat e	1395 40	70	State Highwa Y Agency	Minimizin g the conseque nces of leaving the road	Road Safety Audit
Davidson Co, SR 255	Roadway Roadway - other	0.02 Mile	225907	251008	HSIP (Sectio	Urban Principal Arterial -	1729 0	45	State Highwa Y	Minimizin g the conseque	Road Safety Audit

		S			n 148)	Other			Agency	nces of leaving the road	
Davidson Co	Roadway Roadway - other	0.01 Mile s	18000	20000	HSIP (Sectio n 148)	Rural Local Road or Street	0	0	County Highwa Y Agency	Minimizin g the conseque nces of leaving the road	Road Safety Audit
Davidson Co	Roadway Roadway - other	1.39 Mile s	18000	20000	HSIP (Sectio n 148)	Rural Local Road or Street	0	0	County Highwa Y Agency	Minimizin g the conseque nces of leaving the road	Road Safety Audit
Davidson Co, SR 65	Roadway Roadway - other	0.01 Mile s	11143. 74	1729.6 7	HSIP (Sectio n 148)	Rural Minor Arterial	1055 0	45	State Highwa Y Agency	Minimizin g the conseque nces of leaving the road	Road Safety Audit
Davidson Co, I 65	Roadway Roadway - other	1.39 Mile s	18000	20000	HSIP (Sectio n 148)	Urban Principal Arterial - Interstat e	9588 0	70	State Highwa Y Agency	Minimizin g the conseque nces of leaving	Road Safety Audit

										the road	
Davidson Co, I 40	Roadway Roadway - other	0.1 Mile s	25118. 47	27908. 09	HSIP (Sectio n 148)	Urban Principal Arterial - Interstat e	1281 50	70	State Highwa Y Agency	Minimizin g the conseque nces of leaving the road	Road Safety Audit
Davidson Co, I 65	Roadway Roadway - other	0.95 Mile s	170.07	170.07	HSIP (Sectio n 148)	Urban Principal Arterial - Interstat e	7819 0	70	State Highwa Y Agency	Minimizin g the conseque nces of leaving the road	Road Safety Audit
Davidson Co, SR 65	Roadway Roadway - other	0.73 Mile s	18000	20000	HSIP (Sectio n 148)	Urban Principal Arterial - Other	2449 0	45	State Highwa Y Agency	Minimizin g the conseque nces of leaving the road	Road Safety Audit
Davidson Co, SR 155	Roadway Roadway - other	6.34 Mile s	15696. 53	15696. 53	HSIP (Sectio n 148)	Rural Principal Arterial - Other	2866 0	65	State Highwa y Agency	Minimizin g the conseque nces of leaving the road	Road Safety Audit

Davidson Co, SR 255	Roadway Roadway - other	2.87 Mile s	50085	50085	HSIP (Sectio n 148)	Urban Principal Arterial - Other	3170 0	40	State Highwa Y Agency	Minimizin g the conseque nces of leaving	Road Safety Audit
Davidson Co, SR 1	Roadway Roadway - other	5.7 Mile s	43320	48133	HSIP (Sectio n 148)	Urban Principal Arterial - Other	1964 0	45	State Highwa Y Agency	the road Minimizin g the conseque nces of leaving the road	Road Safety Audit
Davidson Co, SR 11	Roadway Roadway - other	2.46 Mile s	30065	33405	HSIP (Sectio n 148)	Urban Minor Arterial	1990 0	55	State Highwa Y Agency	Minimizin g the conseque nces of leaving the road	Road Safety Audit
Davidson Co, SR 12	Roadway Roadway - other	6.78 Mile s	219133	243482	HSIP (Sectio n 148)	Rural Minor Arterial	1158 0	55	State Highwa Y Agency	Minimizin g the conseque nces of leaving the road	Road Safety Audit
Davidson Co, SR 65	Roadway Roadway - other	1.33 Mile	45552	50613	HSIP (Sectio	Urban Minor	1670 0	55	State Highwa Y	Minimizin g the conseque	Road Safety Audit

		S			n 148)	Arterial			Agency	nces of leaving the road	
Davidson Co, SR 155	Roadway Roadway - other	1.29 Mile s	994.01	994.01	HSIP (Sectio n 148)	Urban Principal Arterial - Other	4582 0	70	State Highwa y Agency	Minimizin g the conseque nces of leaving the road	Road Safety Audit
Davidson Co, SR 254	Roadway Roadway - other	4.01 Mile s	160534	178371	HSIP (Sectio n 148)	Urban Principal Arterial - Other	3423 0	45	State Highwa Y Agency	Minimizin g the conseque nces of leaving the road	Road Safety Audit
Davidson Co, SR 255	Roadway Roadway - other	3.25 Mile s	18823. 66	20914. 96	HSIP (Sectio n 148)	Urban Minor Arterial	2942 0	40	State Highwa y Agency	Minimizin g the conseque nces of leaving the road	Road Safety Audit
Davidson/Su mner Co, SR 386	Roadway Roadway - other	12.6 6 Mile s	136000	151111	HSIP (Sectio n 148)	Urban Principal Arterial - Other Freeways and	3830	65	State Highwa y Agency	Minimizin g the conseque nces of leaving	Road Safety Audit

						Expressw ays				the road	
Decatur Co, SR 114	Roadway Roadway - other	6.57 Mile s	62000	62000	HSIP (Sectio n 148)	Rural Major Collector	800	40	State Highwa Y Agency	Minimizin g the conseque nces of leaving the road	Road Safety Audit
Decatur Co, SR 202	Roadway Roadway - other	6.38 Mile s	62000	62000	HSIP (Sectio n 148)	Rural Major Collector	380	35	State Highwa Y Agency	Minimizin g the conseque nces of leaving the road	Road Safety Audit
Dekalb Co, SR 141	Roadway Roadway - other	3.33 Mile s	70000	70000	HSIP (Sectio n 148)	Rural Major Collector	280	45	State Highwa Y Agency	Minimizin g the conseque nces of leaving the road	Road Safety Audit
Dekalb Co, SR 264	Roadway Roadway - other	5.48 Mile s	92000	92000	HSIP (Sectio n 148)	Rural Major Collector	530	45	State Highwa Y Agency	Minimizin g the conseque nces of leaving the road	Road Safety Audit

Dekalb Co, SR 96	Roadway Roadway - other	2.97 Mile s	99000	99000	HSIP (Sectio n 148)	Rural Major Collector	770	45	State Highwa y Agency	Minimizin g the conseque nces of leaving the road	Road Safety Audit
Dekalb Co, SR 56	Roadway Roadway - other	11.7 6 Mile s	313000	313000	HSIP (Sectio n 148)	Rural Minor Arterial	3390	45	State Highwa Y Agency	Minimizin g the conseque nces of leaving the road	Road Safety Audit
Dekalb Co, SR 56	Roadway Roadway - other	3.35 Mile s	63919	63919	HSIP (Sectio n 148)	Rural Minor Arterial	6720	30	State Highwa Y Agency	Minimizin g the conseque nces of leaving the road	Road Safety Audit
Dickson Co	Roadway Roadway - other	0 Mile s	13500	15000	HSIP (Sectio n 148)	Rural Local Road or Street	0	0	County Highwa y Agency	Minimizin g the conseque nces of leaving the road	Local Roads initiative Program
Dickson Co, SR 46	Roadway Roadway - other	0.1 Mile	18000	20000	HSIP (Sectio	Rural Major	1870	45	State Highwa Y	Minimizin g the conseque	Road Safety Audit

		S			n 148)	Collector			Agency	nces of leaving the road	
Dickson Co, SR 49	Roadway Roadway - other	6.4 Mile s	2375	2375	HSIP (Sectio n 148)	Rural Minor Arterial	880	40	State Highwa y Agency	Minimizin g the conseque nces of leaving the road	Road Safety Audit
Dickson Co, SR 235	Roadway Roadway - other	2.06 Mile s	93081. 09	103423 .66	HSIP (Sectio n 148)	Urban Minor Arterial	3020	40	State Highwa Y Agency	Minimizin g the conseque nces of leaving the road	Road Safety Audit
Dickson Co, SR 47	Roadway Roadway - other	3.96 Mile s	59450	59450	HSIP (Sectio n 148)	Rural Major Collector	1380	50	State Highwa Y Agency	Minimizin g the conseque nces of leaving the road	Road Safety Audit
Dickson Co, SR 48	Roadway Roadway - other	9.85 Mile s	644.81	644.81	HSIP (Sectio n 148)	Rural Major Collector	2900	45	State Highwa Y Agency	Minimizin g the conseque nces of leaving	Road Safety Audit

										the road	
Dickson Co, SR 48	Roadway Roadway - other	9.49 Mile s	97200	108000	HSIP (Sectio n 148)	Rural Minor Arterial	3040	55	State Highwa Y Agency	Minimizin g the conseque nces of leaving the road	Road Safety Audit
Dyer Co, SR 78	Roadway Roadway - other	2.75 Mile s	216116	240128	HSIP (Sectio n 148)	Urban Principal Arterial - Other	7120	40	State Highwa Y Agency	Minimizin g the conseque nces of leaving the road	Road Safety Audit
Dyer Co, SR 3	Roadway Roadway - other	6.03 Mile s	2297.6 2	2297.6 2	HSIP (Sectio n 148)	Rural Principal Arterial - Other	1048 0	70	State Highwa Y Agency	Minimizin g the conseque nces of leaving the road	Road Safety Audit
Fayette Co	Roadway Roadway - other	0 Mile s	36000	40000	HSIP (Sectio n 148)	Urban Local Road or Street	0	0	County Highwa y Agency	Minimizin g the conseque nces of leaving the road	Local Roads initiative Program

Fayette Co, SR 76	Roadway Roadway - other	3.88 Mile s	269.6	269.6	HSIP (Sectio n 148)	Rural Minor Arterial	6070	45	State Highwa Y Agency	Minimizin g the conseque nces of leaving the road	Road Safety Audit
Fayette Co, SR 1	Roadway Roadway - other	7.86 Mile s	26379. 81	26379. 81	HSIP (Sectio n 148)	Rural Minor Arterial	2840	55	State Highwa y Agency	Minimizin g the conseque nces of leaving the road	Road Safety Audit
Fayette Co, SR 15	Roadway Roadway - other	2.56 Mile s	320.8	320.8	HSIP (Sectio n 148)	Rural Principal Arterial - Other	1015 0	45	State Highwa Y Agency	Minimizin g the conseque nces of leaving the road	Road Safety Audit
Fentress Co, SR 28	Roadway Roadway - other	3.07 Mile s	56132	62369	HSIP (Sectio n 148)	Rural Principal Arterial - Other	6670	45	State Highwa Y Agency	Minimizin g the conseque nces of leaving the road	Road Safety Audit
Franklin Co, SR 121	Roadway Roadway - other	8.65 Mile	118000	118000	HSIP (Sectio	Rural Major	800	45	State Highwa Y	Minimizin g the conseque	Road Safety Audit

		S			n 148)	Collector			Agency	nces of leaving the road	
Franklin Co, SR 16	Roadway Roadway - other	0.1 Mile s	4500	5000	HSIP (Sectio n 148)	Urban Minor Arterial	1660	55	State Highwa y Agency	Minimizin g the conseque nces of leaving the road	Road Safety Audit
Franklin Co	Roadway Roadway - other	0 Mile s	36000	40000	HSIP (Sectio n 148)	Urban Local Road or Street	0	0	County Highwa Y Agency	Minimizin g the conseque nces of leaving the road	Local Roads initiative Program
Franklin Co, SR 433	Roadway Roadway - other	0.1 Mile s	95000	95000	HSIP (Sectio n 148)	Rural Minor Arterial	3800	45	State Highwa Y Agency	Minimizin g the conseque nces of leaving the road	Road Safety Audit
Franklin Co, SR 476	Roadway Roadway - other	6.3 Mile s	78000	78000	HSIP (Sectio n 148)	Rural Major Collector	1470	45	State Highwa Y Agency	Minimizin g the conseque nces of leaving	Road Safety Audit

										the road	
Gibson Co, SR 104	Roadway Roadway - other	3.19 Mile s	128.35	128.35	HSIP (Sectio n 148)	Urban Minor Arterial	1540	45	State Highwa y Agency	Minimizin g the conseque nces of leaving the road	Road Safety Audit
Gibson Co, SR 152	Roadway Roadway - other	0.01 Mile s	18000	20000	HSIP (Sectio n 148)	Rural Major Collector	1470	55	State Highwa Y Agency	Minimizin g the conseque nces of leaving the road	Road Safety Audit
Gibson Co, SR 152	Roadway Roadway - other	3.98 Mile s	49300	49300	HSIP (Sectio n 148)	Rural Major Collector	1470	55	State Highwa Y Agency	Minimizin g the conseque nces of leaving the road	Road Safety Audit
Gibson Co, SR 186	Roadway Roadway - other	4.02 Mile s	58800	58800	HSIP (Sectio n 148)	Rural Major Collector	1320	55	State Highwa Y Agency	Minimizin g the conseque nces of leaving the road	Road Safety Audit

2013 Tennessee Highway Safe

Gibson Co, SR 5	Roadway Roadway - other	0.55 Mile s	15800	15800	HSIP (Sectio n 148)	Urban Minor Arterial	3870	45	State Highwa y Agency	Minimizin g the conseque nces of leaving the road	Road Safety Audit
Gibson Co, SR 104	Roadway Roadway - other	4.76 Mile s	84000	84000	HSIP (Sectio n 148)	Rural Principal Arterial - Other	1560	65	State Highwa Y Agency	Minimizin g the conseque nces of leaving the road	Road Safety Audit
Gibson Co, SR 366	Roadway Roadway - other	2.55 Mile s	129100	129100	HSIP (Sectio n 148)	Urban Principal Arterial - Other	4210	40	State Highwa Y Agency	Minimizin g the conseque nces of leaving the road	Road Safety Audit
Gibson Co, SR 457	Roadway Roadway - other	4.02 Mile s	70400	70400	HSIP (Sectio n 148)	Rural Principal Arterial - Other	1000	55	State Highwa Y Agency	Minimizin g the conseque nces of leaving the road	Road Safety Audit
Gibson Co, SR 43	Roadway Roadway - other	0.16 Mile	603	670	HSIP (Sectio	Rural Principal Arterial -	1447 0	55	State Highwa Y	Minimizin g the conseque	Road Safety Audit

		S			n 148)	Other			Agency	nces of leaving the road	
Gibson Co, SR 43	Roadway Roadway - other	3.82 Mile s	329609	366233	HSIP (Sectio n 148)	Urban Principal Arterial - Other	1066 0	35	State Highwa Y Agency	Minimizin g the conseque nces of leaving the road	Road Safety Audit
Gibson Co, SR 5	Roadway Roadway - other	1.64 Mile s	74083	74083	HSIP (Sectio n 148)	Urban Minor Arterial	5050	40	State Highwa Y Agency	Minimizin g the conseque nces of leaving the road	Road Safety Audit
Gibson Co, SR 76	Roadway Roadway - other	1.06 Mile s	32748	32748	HSIP (Sectio n 148)	Urban Minor Arterial	1530	45	State Highwa Y Agency	Minimizin g the conseque nces of leaving the road	Local Roads initiative Program
Giles Co	Roadway Roadway - other	0 Mile s	36000	40000	HSIP (Sectio n 148)	Rural Local Road or Street	0	0	County Highwa y Agency	Minimizin g the conseque nces of leaving	Road Safety Audit

										the road	
Giles Co, SR 7	Roadway Roadway - other	6.22 Mile s	72000	72000	HSIP (Sectio n 148)	Rural Minor Arterial	3360	55	State Highwa Y Agency	Minimizin g the conseque nces of leaving the road	Road Safety Audit
Giles Co	Roadway Roadway - other	6.28 Mile s	18000	20000	HSIP (Sectio n 148)	Rural Local Road or Street	0	0	County Highwa Y Agency	Minimizin g the conseque nces of leaving the road	Road Safety Audit
Giles Co, SR 11	Roadway Roadway - other	5.9 Mile s	16893. 81	16893. 81	HSIP (Sectio n 148)	Rural Minor Arterial	2870	45	State Highwa Y Agency	Minimizin g the conseque nces of leaving the road	Road Safety Audit
Grainger Co	Roadway Roadway - other	2.42 Mile s	112500	113000	HSIP (Sectio n 148)	Rural Local Road or Street	0	0	County Highwa y Agency	Minimizin g the conseque nces of leaving the road	Road Safety Audit

Grainger Co	Roadway Roadway - other	3.13 Mile s	120500	121000	HSIP (Sectio n 148)	Rural Local Road or Street	0	0	County Highwa Y Agency	Minimizin g the conseque nces of leaving the road	Road Safety Audit
Grainger Co	Roadway Roadway - other	1.98 Mile s	108500	109000	HSIP (Sectio n 148)	Rural Local Road or Street	0	0	County Highwa y Agency	Minimizin g the conseque nces of leaving the road	Local Roads initiative Program
Grainger Co	Roadway Roadway - other	0 Mile s	36000	40000	HSIP (Sectio n 148)	Rural Local Road or Street	0	0	County Highwa Y Agency	Minimizin g the conseque nces of leaving the road	Road Safety Audit
Grainger Co, SR 375	Roadway Roadway - other	5.5 Mile s	0.01	0.01	HSIP (Sectio n 148)	Rural Major Collector	1490	55	State Highwa Y Agency	Minimizin g the conseque nces of leaving the road	Road Safety Audit
Grainger Co, SR 375	Roadway Roadway - other	4.67 Mile	75000	75000	HSIP (Sectio	Rural Major	1620	45	State Highwa Y	Minimizin g the conseque	Road Safety Audit

		S			n 148)	Collector			Agency	nces of leaving the road	
Grainger Co, SR 32	Roadway Roadway - other	4.71 Mile s	164250	182500	HSIP (Sectio n 148)	Rural Principal Arterial - Other	7720	55	State Highwa Y Agency	Minimizin g the conseque nces of leaving the road	Road Safety Audit
Greene Co, SR 107	Roadway Roadway - other	0.3 Mile s	13761	15290	HSIP (Sectio n 148)	Rural Minor Arterial	4230	55	State Highwa Y Agency	Minimizin g the conseque nces of leaving the road	Road Safety Audit
Greene Co, SR 107	Roadway Roadway - other	0.02 Mile s	4500	5000	HSIP (Sectio n 148)	Rural Minor Arterial	5800	55	State Highwa Y Agency	Minimizin g the conseque nces of leaving the road	Road Safety Audit
Greene Co	Roadway Roadway - other	3.21 Mile s	33841	33441	HSIP (Sectio n 148)	Rural Local Road or Street	0	0	County Highwa Y Agency	Minimizin g the conseque nces of leaving	Road Safety Audit

										the road	
Greene Co	Roadway Roadway - other	3.38 Mile s	33044	32544	HSIP (Sectio n 148)	Rural Local Road or Street	0	0	County Highwa y Agency	Minimizin g the conseque nces of leaving the road	Road Safety Audit
Greene Co, SR 172	Roadway Roadway - other	2.08 Mile s	11651. 86	12520. 83	HSIP (Sectio n 148)	Rural Major Collector	4480	45	State Highwa Y Agency	Minimizin g the conseque nces of leaving the road	Road Safety Audit
Greene Co, SR 172	Roadway Roadway - other	3.66 Mile s	17934. 54	18369. 72	HSIP (Sectio n 148)	Rural Major Collector	3440	55	State Highwa Y Agency	Minimizin g the conseque nces of leaving the road	Road Safety Audit
Greene Co	Roadway Roadway - other	0 Mile s	286000	286000	HSIP (Sectio n 148)	Rural Local Road or Street	0	0	County Highwa y Agency	Minimizin g the conseque nces of leaving the road	Local Roads initiative Program

2013 Tennessee High

Greene Co,	Roadway Roadway -	0.01	175050	194500	HSIP	Rural	1211	55	State	Minimizin	Road Safety
SR 34	other	Mile s	0	0	(Sectio n 148)	Principal Arterial - Other	0		Highwa y Agency	g the conseque nces of leaving the road	Audit
Greene Co, SR 34	Roadway Roadway - other	0.01 Mile s	53100	57000	HSIP (Sectio n 148)	Urban Principal Arterial - Other	2692 0	45	State Highwa Y Agency	Minimizin g the conseque nces of leaving the road	Road Safety Audit
Greene Co, SR 70	Roadway Roadway - other	0.01 Mile s	4740.2 8	4740.2 8	HSIP (Sectio n 148)	Rural Minor Arterial	1050	55	State Highwa Y Agency	Minimizin g the conseque nces of leaving the road	Road Safety Audit
Greene Co. SR-70	Roadway Roadway - other	5.11 Mile s	42900	42900	HSIP (Sectio n 148)	Rural Minor Arterial	2410	55	State Highwa Y Agency	Minimizin g the conseque nces of leaving the road	Road Safety Audit
Greene Co. SR-70	Roadway Roadway - other	3.4 Mile	6582.9 9	6582.9 9	HSIP (Sectio	Rural Minor	2410	55	State Highwa Y	Minimizin g the conseque	Road Safety Audit

		S			n 148)	Arterial			Agency	nces of leaving the road	
Grundy Co. SR-108	Roadway Roadway - other	5.79 Mile s	10707. 5	10707. 5	HSIP (Sectio n 148)	Rural Minor Arterial	4260	55	State Highwa Y Agency	Minimizin g the conseque nces of leaving the road	Road Safety Audit
Grundy Co. SR-108	Roadway Roadway - other	5.22 Mile s	14853. 23	14853. 23	HSIP (Sectio n 148)	Rural Major Collector	2290	55	State Highwa Y Agency	Minimizin g the conseque nces of leaving the road	Road Safety Audit
Grundy Co. SR-2	Roadway Roadway - other	3.5 Mile s	41000	41000	HSIP (Sectio n 148)	Rural Major Collector	1150	55	State Highwa Y Agency	Minimizin g the conseque nces of leaving the road	Road Safety Audit
Grundy Co. SR-56	Roadway Roadway - other	3.15 Mile s	4372	4372	HSIP (Sectio n 148)	Rural Minor Arterial	720	35	State Highwa Y Agency	Minimizin g the conseque nces of leaving	Road Safety Audit

										the road	
Hamblen Co. 3840	Roadway Roadway - other	0 Mile s	6474.8 5	6474.8 5	HSIP (Sectio n 148)	Other	6120	30	County Highwa Y Agency	Minimizin g the conseque nces of leaving the road	Road Safety Audit
Hamblen Co. SR-34	Roadway Roadway - other	9.87 Mile s	67989. 47	67989. 47	HSIP (Sectio n 148)	Urban Principal Arterial - Other	1317 0	45	State Highwa Y Agency	Minimizin g the conseque nces of leaving the road	Road Safety Audit
Hamblen Co. SR-340	Roadway Roadway - other	2.26 Mile s	12850. 34	12850. 34	HSIP (Sectio n 148)	Rural Major Collector	1400	40	State Highwa Y Agency	Minimizin g the conseque nces of leaving the road	Road Safety Audit
Jefferson Co. SR-341	Roadway Roadway - other	6.08 Mile s	229.31	229.31	HSIP (Sectio n 148)	Rural Major Collector	2030	45	State Highwa y Agency	Minimizin g the conseque nces of leaving the road	Road Safety Audit

2013 Tennessee Highway Safety Improvement Program

Hamilton Co. SR-8	Advanced technology and ITS Advanced technology and ITS - other	0 Mile s	15000	15000	HSIP (Sectio n 148)	Urban Principal Arterial - Other	0	0	State Highwa y Agency	Increasing driver safety awarenes s	Road Safety Audit
Hamilton Co. SR-8	Advanced technology and ITS Advanced technology and ITS - other	0 Mile s	35000	35000	HSIP (Sectio n 148)	Urban Principal Arterial - Other	0	0	State Highwa y Agency	Increasing driver safety awarenes s	Road Safety Audit
Hamilton Co. SR-2	Roadway Roadway - other	0.07 Mile s	20000	18000	HSIP (Sectio n 148)	Urban Minor Arterial	3840	45	State Highwa y Agency	Minimizin g the conseque nces of leaving the road	Road Safety Audit
Hamilton Co. SR-2	Roadway Roadway - other	0 Mile s	20000	18000	HSIP (Sectio n 148)	Urban Minor Arterial	1203 0	55	State Highwa y Agency	Minimizin g the conseque nces of leaving the road	Road Safety Audit
Hamilton Co. 2205	Roadway Roadway - other	0 Mile s	20000	18000	HSIP (Sectio n 148)	Urban Minor Arterial	2770	40	County Highwa y Agency	Minimizin g the conseque nces of leaving	Road Safety Audit

										the road	
Hamilton Co. SR-312	Roadway Roadway - other	14.2 6 Mile s	38100	38100	HSIP (Sectio n 148)	Rural Major Collector	720	45	State Highwa y Agency	Minimizin g the conseque nces of leaving the road	Road Safety Audit
Hamilton Co. SR-312	Roadway Roadway - other	3.48 Mile s	49000	49000	HSIP (Sectio n 148)	Other	4340	50	State Highwa Y Agency	Minimizin g the conseque nces of leaving the road	Road Safety Audit
Hamilton Co. SR-319	Roadway Roadway - other	8.76 Mile s	161000	161000	HSIP (Sectio n 148)	Urban Principal Arterial - Other	9080	40	State Highwa Y Agency	Minimizin g the conseque nces of leaving the road	Road Safety Audit
Hamilton Co. SR-58	Roadway Roadway - other	2.16 Mile s	910.75	910.75	HSIP (Sectio n 148)	Urban Minor Arterial	6490	40	State Highwa y Agency	Minimizin g the conseque nces of leaving the road	Road Safety Audit

2013 Tennessee Highway Safety Improvement Program

Hamilton Co. SR-8	Roadway Roadway - other	0 Mile s	514323	462891	HSIP (Sectio n 148)	Urban Minor Arterial	2807 0	35	State Highwa Y Agency	Minimizin g the conseque nces of leaving the road	Road Safety Audit
Hamilton Co. I-75	Roadway Roadway - other	0.19 Mile s	177920 .48	160128 .44	HSIP (Sectio n 148)	Urban Principal Arterial - Interstat e	1187 00	55	State Highwa y Agency	Minimizin g the conseque nces of leaving the road	Road Safety Audit
Hamilton Co. I-75	Roadway Roadway - other	0.1 Mile s	770869	693782	HSIP (Sectio n 148)	Urban Minor Arterial	5763 6	55	State Highwa Y Agency	Minimizin g the conseque nces of leaving the road	Road Safety Audit
Hamilton Co. SR-27	Roadway Roadway - other	2.31 Mile s	372440	693782	HSIP (Sectio n 148)	Urban Principal Arterial - Other	3174 0	40	State Highwa Y Agency	Minimizin g the conseque nces of leaving the road	Road Safety Audit
Hamilton Co SR-58	Roadway Roadway - other	2.77 Mile	107151	107151	HSIP (Sectio	Urban Principal Arterial -	2785 0	50	State Highwa Y	Minimizin g the conseque	Road Safety Audit

		S			n 148)	Other			Agency	nces of leaving the road	
Hancock Co. SR-33	Roadway Roadway - other	5.59 Mile s	17000	17000	HSIP (Sectio n 148)	Rural Minor Arterial	640	40	State Highwa Y Agency	Minimizin g the conseque nces of leaving the road	Road Safety Audit
Hancock Co. SR-31	Roadway Roadway - other	9.89 Mile s	721.58	721.58	HSIP (Sectio n 148)	Rural Minor Arterial	1990	50	State Highwa Y Agency	Minimizin g the conseque nces of leaving the road	Road Safety Audit
Hardeman Co. SR-100	Roadway Roadway - other	1.68 Mile s	66000	66000	HSIP (Sectio n 148)	Rural Principal Arterial - Other	5890	45	State Highwa Y Agency	Minimizin g the conseque nces of leaving the road	Road Safety Audit
Hardeman Co. SR-15	Roadway Roadway - other	4.4 Mile s	149000	149000	HSIP (Sectio n 148)	Rural Principal Arterial - Other	5110	45	State Highwa Y Agency	Minimizin g the conseque nces of leaving	Road Safety Audit

										the road	
Hardeman Co. SR-15	Roadway Roadway - other	4.83 Mile s	162700	162700	HSIP (Sectio n 148)	Rural Principal Arterial - Other	5390	45	State Highwa Y Agency	Minimizin g the conseque nces of leaving the road	Road Safety Audit
Hardeman Co. 3500	Roadway Roadway - other	0 Mile s	40000	36000	HSIP (Sectio n 148)	Rural Principal Arterial - Interstat e	0	0	State Highwa Y Agency	Minimizin g the conseque nces of leaving the road	Local Roads initiative Program
Hardeman Co. SR-57	Roadway Roadway - other	6.52 Mile s	77907	77907	HSIP (Sectio n 148)	Rural Minor Arterial	2160	55	State Highwa Y Agency	Minimizin g the conseque nces of leaving the road	Road Safety Audit
Hardin Co SR-142	Roadway Roadway - other	4.08 Mile s	40000	40000	HSIP (Sectio n 148)	Rural Major Collector	2340	55	State Highwa y Agency	Minimizin g the conseque nces of leaving the road	Road Safety Audit

Hardin Co . SR-142	Roadway Roadway - other	4.08 Mile s	20000	18000	HSIP (Sectio n 148)	Rural Major Collector	2340	55	State Highwa Y Agency	Minimizin g the conseque nces of leaving the road	Road Safety Audit
Hardin Co. SR-22	Roadway Roadway - other	4.7 Mile s	5204.7 9	5204.7 9	HSIP (Sectio n 148)	Rural Minor Arterial	2120	55	State Highwa y Agency	Minimizin g the conseque nces of leaving the road	Road Safety Audit
Hawkins Co. SR-1	Roadway Roadway - other	3.08 Mile s	53700	48330	HSIP (Sectio n 148)	Rural Principal Arterial - Other	1325 0	45	State Highwa y Agency	Minimizin g the conseque nces of leaving the road	Road Safety Audit
Hawkins Co. 1356	Roadway Roadway - other	5.76 Mile s	84110. 56	84038. 35	HSIP (Sectio n 148)	Rural Minor Collector	580	30	County Highwa Y Agency	Minimizin g the conseque nces of leaving the road	Road Safety Audit
Hawkins Co. SR-346	Roadway Roadway - other	8.05 Mile	5180	5180	HSIP (Sectio	Urban Minor	2380	45	State Highwa Ƴ	Minimizin g the conseque	Road Safety Audit

		S			n 148)	Arterial			Agency	nces of leaving the road	
Hawkins Co. SR-347	Roadway Roadway - other	9.62 Mile s	26800	26800	HSIP (Sectio n 148)	Rural Major Collector	6210	40	State Highwa y Agency	Minimizin g the conseque nces of leaving the road	Road Safety Audit
Hawkins Co. 1434	Roadway Roadway - other	0.29 Mile s	2627.5 6	2328.7 9	HSIP (Sectio n 148)	Rural Minor Collector	310	40	County Highwa Y Agency	Minimizin g the conseque nces of leaving the road	Road Safety Audit
Hawkins Co. SR-66	Roadway Roadway - other	10.6 1 Mile s	38463. 7	38463. 7	HSIP (Sectio n 148)	Rural Major Collector	480	45	State Highwa y Agency	Minimizin g the conseque nces of leaving the road	Road Safety Audit
Haywood Co. 3800	Roadway Roadway - other	0 Mile s	50000	45000	HSIP (Sectio n 148)	Rural Major Collector	0	0	County Highwa y Agency	Minimizin g the conseque nces of leaving	Local Roads initiative Program

										the road	
Haywood Co. SR-76	Roadway Roadway - other	4.27 Mile s	15947	15947	HSIP (Sectio n 148)	Rural Minor Arterial	2740	55	State Highwa y Agency	Minimizin g the conseque nces of leaving the road	Road Safety Audit
Haywood Co. SR-179	Railroad grade crossings Upgrade railroad crossing signal	0 Mile s	200000	180000	HSIP (Sectio n 148)	Rural Major Collector	580	55	State Highwa Y Agency	Minimizin g the conseque nces of leaving the road	Road Safety Audit
Haywood Co. SR-1	Roadway Roadway - other	4.96 Mile s	11627. 82	11627. 82	HSIP (Sectio n 148)	Rural Minor Arterial	2290	55	State Highwa Y Agency	Minimizin g the conseque nces of leaving the road	Road Safety Audit
Henderson Co. 3900	Roadway Roadway - other	0 Mile s	50000	45000	HSIP (Sectio n 148)	Rural Local Road or Street	0	0	County Highwa y Agency	Minimizin g the conseque nces of leaving the road	Local Roads initiative Program

Henry Co. SR-69	Roadway Roadway - other	8.37 Mile s	0.01	0.01	HSIP (Sectio n 148)	Rural Major Collector	1030	55	State Highwa Y Agency	Minimizin g the conseque nces of leaving the road	Road Safety Audit
Henry Co. SR-69	Roadway Roadway - other	4.54 Mile s	15609	15609	HSIP (Sectio n 148)	Rural Principal Arterial - Other	4870	55	State Highwa y Agency	Minimizin g the conseque nces of leaving the road	Road Safety Audit
Henry Co. SR-76	Roadway Roadway - other	0.81 Mile s	24647. 05	24647. 05	HSIP (Sectio n 148)	Rural Principal Arterial - Other	4170	55	State Highwa Y Agency	Minimizin g the conseque nces of leaving the road	Road Safety Audit
Hickman Co. SR-230	Roadway Roadway - other	9.15 Mile s	25659. 05	25659. 05	HSIP (Sectio n 148)	Rural Major Collector	600	50	State Highwa Y Agency	Minimizin g the conseque nces of leaving the road	Road Safety Audit
Hickman Co. 4100	Roadway Roadway - other	0 Mile	50000	45000	HSIP (Sectio	Rural Local Road or	0	0	County Highwa Y	Minimizin g the conseque	Local Roads initiative

		S			n 148)	Street			Agency	nces of leaving the road	Program
Hickman Co. SR-48	Roadway Roadway - other	6.52 Mile s	10122. 11	10122. 11	HSIP (Sectio n 148)	Rural Major Collector	1480	50	State Highwa Y Agency	Minimizin g the conseque nces of leaving the road	Road Safety Audit
Hickman Co. SR-48	Roadway Roadway - other	6.43 Mile s	54000	54000	HSIP (Sectio n 148)	Rural Minor Arterial	2200	40	State Highwa Y Agency	Minimizin g the conseque nces of leaving the road	Road Safety Audit
Hickman Co. SR-7	Roadway Roadway - other	8.1 Mile s	209000	209000	HSIP (Sectio n 148)	Rural Minor Arterial	2870	55	State Highwa Y Agency	Minimizin g the conseque nces of leaving the road	Road Safety Audit
Houston Co. 4200	Roadway Roadway - other	0 Mile s	5000	4500	HSIP (Sectio n 148)	Rural Local Road or Street	0	0	County Highwa y Agency	Minimizin g the conseque nces of leaving	Local Roads initiative Program

										the road	
Houston Co. SR-147	Roadway Roadway - other	6.2 Mile s	3863.4 8	3863.4 8	HSIP (Sectio n 148)	Rural Major Collector	1200	45	State Highwa Y Agency	Minimizin g the conseque nces of leaving the road	Road Safety Audit
Humphreys Co. 0A259	Roadway Roadway - other	1.75 Mile s	5000	4500	HSIP (Sectio n 148)	Rural Local Road or Street	0	0	County Highwa Y Agency	Minimizin g the conseque nces of leaving the road	Road Safety Audit
Humphreys Co. SR-230	Roadway Roadway - other	5.59 Mile s	14158	14158	HSIP (Sectio n 148)	Rural Major Collector	990	55	State Highwa Y Agency	Minimizin g the conseque nces of leaving the road	Road Safety Audit
Humphreys Co. 4300	Roadway Roadway - other	0 Mile s	50000	45000	HSIP (Sectio n 148)	Rural Local Road or Street	0	0	County Highwa y Agency	Minimizin g the conseque nces of leaving the road	Local Roads initiative Program

Humpphreys Co. SR-1	Roadway Roadway - other	7.2 Mile s	72000	72000	HSIP (Sectio n 148)	Rural Minor Arterial	6510	55	State Highwa Y Agency	Minimizin g the conseque nces of leaving the road	Road Safety Audit
Humphreys Co. SR-13	Roadway Roadway - other	0.46 Mile s	12000	10800	HSIP (Sectio n 148)	Rural Minor Arterial	2420	55	State Highwa y Agency	Minimizin g the conseque nces of leaving the road	Road Safety Audit
Humphreys Co. SR-13	Roadway Roadway - other	0.15 Mile s	4000	4000	HSIP (Sectio n 148)	Rural Minor Arterial	3830	55	State Highwa y Agency	Minimizin g the conseque nces of leaving the road	Road Safety Audit
Jackson Co. SR-135	Roadway Roadway - other	5.04 Mile s	109000	109000	HSIP (Sectio n 148)	Rural Major Collector	320	45	State Highwa Y Agency	Minimizin g the conseque nces of leaving the road	Road Safety Audit
Jackson Co. SR-135	Roadway Roadway - other	7.69 Mile	66060	66060	HSIP (Sectio	Rural Major	260	45	State Highwa Y	Minimizin g the conseque	Road Safety Audit

		S			n 148)	Collector			Agency	nces of leaving the road	
Jackson Co. 1410	Roadway Roadway - other	5.37 Mile s	20000	18000	HSIP (Sectio n 148)	Rural Minor Collector	1210	45	State Highwa Y Agency	Minimizin g the conseque nces of leaving the road	Road Safety Audit
Jackson Co. SR-53	Roadway Roadway - other	4.52 Mile s	7867.5 7	7867.5 7	HSIP (Sectio n 148)	Rural Major Collector	500	55	State Highwa Y Agency	Minimizin g the conseque nces of leaving the road	Road Safety Audit
Jackson Co. SR-56	Roadway Roadway - other	10.2 Mile s	153000	153000	HSIP (Sectio n 148)	Rural Minor Arterial	1080	45	State Highwa Y Agency	Minimizin g the conseque nces of leaving the road	Road Safety Audit
Jackson Co. SR-85	Roadway Roadway - other	4.87 Mile s	10558. 64	10558. 64	HSIP (Sectio n 148)	Rural Minor Arterial	1190	45	State Highwa Y Agency	Minimizin g the conseque nces of leaving	Road Safety Audit

										the road	
Jefferson Co. 4500	Roadway Roadway - other	0 Mile s	339500	338850	HSIP (Sectio n 148)	Rural Local Road or Street	0	0	County Highwa Y Agency	Minimizin g the conseque nces of leaving the road	Local Roads initiative Program
Jefferson Co. SR-34	Roadway Roadway - other	0.22 Mile s	96000	86400	HSIP (Sectio n 148)	Rural Minor Arterial	1486 0	55	State Highwa Y Agency	Minimizin g the conseque nces of leaving the road	Road Safety Audit
Jefferson Co. SR-34	Roadway Roadway - other	3.86 Mile s	35000	35000	HSIP (Sectio n 148)	Rural Minor Arterial	1698 0	45	State Highwa Y Agency	Minimizin g the conseque nces of leaving the road	Road Safety Audit
Jefferson SR- 363	Roadway Roadway - other	6.02 Mile s	14511. 17	14511. 17	HSIP (Sectio n 148)	Rural Major Collector	1110	45	State Highwa y Agency	Minimizin g the conseque nces of leaving the road	Road Safety Audit

Jefferson SR-	Roadway Roadway -	10.7	53500	53500	HSIP	Rural	1560	50	State	Minimizin	Road Safety
66	other	8 Mile			(Sectio n 148)	Major Collector			Highwa y	g the conseque	Audit
		S							, Agency	nces of leaving the road	
Jefferson SR- 9	Roadway Roadway - other	0.13 Mile s	51000	45900	HSIP (Sectio n 148)	Rural Major Collector	2530	50	State Highwa y Agency	Minimizin g the conseque nces of leaving the road	Road Safety Audit
Jefferson SR- 341	Roadway Roadway - other	2.27 Mile s	42000	42000	HSIP (Sectio n 148)	Other	3980	35	State Highwa y Agency	Minimizin g the conseque nces of leaving the road	Road Safety Audit
Jefferson SR- 92	Roadway Roadway - other	3 Mile s	41608. 9	37447. 51	HSIP (Sectio n 148)	Urban Principal Arterial - Other	1361 0	45	State Highwa y Agency	Minimizin g the conseque nces of leaving the road	Road Safety Audit
Johnson Co. SR-167	Roadway Roadway - other	6.35 Mile	16584. 87	16584. 87	HSIP (Sectio	Rural Minor	1390	45	State Highwa Y	Minimizin g the conseque	Road Safety Audit

		S			n 148)	Collector			Agency	nces of leaving the road	
Knox Co. 01124	Roadway Roadway - other	0.12 Mile s	294700	267730	HSIP (Sectio n 148)	Other	6400	40	County Highwa y Agency	Minimizin g the conseque nces of leaving the road	Road Safety Audit
Knox Co. SR- 131	Roadway Roadway - other	4.38 Mile s	35000	35000	HSIP (Sectio n 148)	Urban Minor Arterial	7800	45	State Highwa Y Agency	Minimizin g the conseque nces of leaving the road	Road Safety Audit
Knox Co. SR- 33	Roadway Roadway - other	3.1 Mile s	48000	43200	HSIP (Sectio n 148)	Urban Principal Arterial - Other	9490	40	State Highwa Y Agency	Minimizin g the conseque nces of leaving the road	Road Safety Audit
Knox Co. SR- 33	Roadway Roadway - other	0.1 Mile s	44960. 99	40464. 89	HSIP (Sectio n 148)	Urban Principal Arterial - Other	9490	40	State Highwa Y Agency	Minimizin g the conseque nces of leaving	Road Safety Audit

										the road	
Knox Co. 4174	Roadway Roadway - other	0 Mile s	20000	18000	HSIP (Sectio n 148)	Other	5010	35	State Highwa Y Agency	Minimizin g the conseque nces of leaving the road	Road Safety Audit
Knox Co. I- 140	Roadway Roadway - other	0 Mile s	93889	84500	HSIP (Sectio n 148)	Urban Principal Arterial - Interstat e	5631 0	65	State Highwa Y Agency	Minimizin g the conseque nces of leaving the road	Road Safety Audit
Knox Co. I-75	Roadway Roadway - other	0 Mile s	165700 0	149480 0	HSIP (Sectio n 148)	Urban Principal Arterial - Interstat e	8018 0	55	State Highwa Y Agency	Minimizin g the conseque nces of leaving the road	Road Safety Audit
Knox Co. SR- 1	Roadway Roadway - other	2.31 Mile s	79637	71673	HSIP (Sectio n 148)	Urban Principal Arterial - Other	2694 0	45	State Highwa y Agency	Minimizin g the conseque nces of leaving the road	Road Safety Audit

Knox Co. SR- 115	Roadway Roadway - other	4.69 Mile s	126362	126362	HSIP (Sectio n 148)	Urban Principal Arterial - Other	4925 0	55	State Highwa y Agency	Minimizin g the conseque nces of leaving the road	Road Safety Audit
Knox Co. SR- 1	Roadway Roadway - other	7.84 Mile s	8600	7740	HSIP (Sectio n 148)	Urban Principal Arterial - Other	8750	45	State Highwa y Agency	Minimizin g the conseque nces of leaving the road	Road Safety Audit
Knox Co. SR- 169	Roadway Roadway - other	9.57 Mile s	2964	2667	HSIP (Sectio n 148)	Urban Minor Arterial	1661 0	45	State Highwa y Agency	Minimizin g the conseque nces of leaving the road	Road Safety Audit
Knox Co. SR- 331	Roadway Roadway - other	10.4 7 Mile s	52011	52011	HSIP (Sectio n 148)	Urban Minor Arterial	1473 0	45	State Highwa Y Agency	Minimizin g the conseque nces of leaving the road	Road Safety Audit
Lake Co. 4800	Roadway Roadway - other	0 Mile	50000	45000	HSIP (Sectio	Rural Local Road or	0	0	County Highwa Y	Minimizin g the conseque	Local Roads initiative

		S			n 148)	Street			Agency	nces of leaving the road	Program
Lake Co. SR- 78	Roadway Roadway - other	5.66 Mile s	16821. 51	16821. 51	HSIP (Sectio n 148)	Rural Minor Arterial	660	45	State Highwa Y Agency	Minimizin g the conseque nces of leaving the road	Road Safety Audit
Lauderdale Co. 819	Roadway Roadway - other	4.11 Mile s	189000	189000	HSIP (Sectio n 148)	Rural Minor Collector	1190	45	County Highwa Y Agency	Minimizin g the conseque nces of leaving the road	Road Safety Audit
Lauderdale Co. SR-209	Roadway Roadway - other	0 Mile s	43000	38700	HSIP (Sectio n 148)	Rural Major Collector	2030	50	State Highwa Y Agency	Minimizin g the conseque nces of leaving the road	Road Safety Audit
Lauderdale Co. 1484	Roadway Roadway - other	7.21 Mile s	20000	18000	HSIP (Sectio n 148)	Rural Minor Collector	630	45	County Highwa Y Agency	Minimizin g the conseque nces of leaving	Road Safety Audit

										the road	
Lauderdale Co. SR-87	Roadway Roadway - other	10.7 3 Mile s	165798	165798	HSIP (Sectio n 148)	Rural Major Collector	410	50	State Highwa y Agency	Minimizin g the conseque nces of leaving the road	Road Safety Audit
Lauderdale Co. SR-3	Roadway Roadway - other	4.18 Mile s	1011.2 4	1011.2 4	HSIP (Sectio n 148)	Rural Principal Arterial - Other	1094 0	55	State Highwa Y Agency	Minimizin g the conseque nces of leaving the road	Road Safety Audit
Lawrence Co. 5000	Roadway Roadway - other	0 Mile s	5000	4500	HSIP (Sectio n 148)	Rural Local Road or Street	0	0	County Highwa Y Agency	Minimizin g the conseque nces of leaving the road	Local Roads initiative Program
Lawrence Co. SR-98	Roadway Roadway - other	3.97 Mile s	14000	14000	HSIP (Sectio n 148)	Rural Major Collector	0	55	County Highwa y Agency	Minimizin g the conseque nces of leaving the road	Road Safety Audit

Lawrence Co. SR-241	Roadway Roadway - other	0 Mile s	20000	18000	HSIP (Sectio n 148)	Rural Major Collector	990	50	State Highwa y Agency	Minimizin g the conseque nces of leaving the road	Road Safety Audit
Lawrence Co. SR-242	Roadway Roadway - other	4.65 Mile s	89000	89000	HSIP (Sectio n 148)	Rural Major Collector	300	45	State Highwa Y Agency	Minimizin g the conseque nces of leaving the road	Road Safety Audit
Lawrence Co. SR-6	Roadway Roadway - other	5.27 Mile s	119971	107974	HSIP (Sectio n 148)	Rural Principal Arterial - Other	1040 0	55	State Highwa Y Agency	Minimizin g the conseque nces of leaving the road	Road Safety Audit
Lincoln Co. SR-110	Roadway Roadway - other	3.09 Mile s	35000	31500	HSIP (Sectio n 148)	Rural Major Collector	4660	55	State Highwa Y Agency	Minimizin g the conseque nces of leaving the road	Road Safety Audit
Lincoln Co. SR-110	Roadway Roadway - other	1.95 Mile	53000	53000	HSIP (Sectio	Rural Major	4500	45	State Highwa Y	Minimizin g the conseque	Road Safety Audit

		S			n 148)	Collector			Agency	nces of leaving the road	
Lincoln Co. SR-121	Roadway Roadway - other	4.35 Mile s	104000	104000	HSIP (Sectio n 148)	Rural Major Collector	1040	40	State Highwa y Agency	Minimizin g the conseque nces of leaving the road	Road Safety Audit
Lincoln Co. SR-275	Roadway Roadway - other	7.03 Mile s	130000	130000	HSIP (Sectio n 148)	Rural Major Collector	610	55	State Highwa Y Agency	Minimizin g the conseque nces of leaving the road	Road Safety Audit
Lincoln Co. SR-10	Roadway Roadway - other	0 Mile s	20000	18000	HSIP (Sectio n 148)	Rural Principal Arterial - Other	1435 0	55	State Highwa Y Agency	Minimizin g the conseque nces of leaving the road	Road Safety Audit
Lincoln Co. SR-129	Roadway Roadway - other	7 Mile s	9924.4 4	9924.4 4	HSIP (Sectio n 148)	Rural Major Collector	570	45	State Highwa Y Agency	Minimizin g the conseque nces of leaving	Road Safety Audit

										the road	
Lincoln Co. 5200	Roadway Roadway - other	0 Mile s	40000	36000	HSIP (Sectio n 148)	Rural Local Road or Street	0	0	County Highwa Y Agency	Minimizin g the conseque nces of leaving the road	Local Roads initiative Program
Lincoln Co. SR-15	Roadway Roadway - other	6.39 Mile s	191516	172364	HSIP (Sectio n 148)	Rural Principal Arterial - Other	4320	65	State Highwa Y Agency	Minimizin g the conseque nces of leaving the road	Road Safety Audit
Lincoln Co. SR-10	Roadway Roadway - other	7.93 Mile s	79000	79000	HSIP (Sectio n 148)	Rural Principal Arterial - Other	2150	55	State Highwa Y Agency	Minimizin g the conseque nces of leaving the road	Road Safety Audit
Loudon Co. 5300	Roadway Roadway - other	0 Mile s	275500	274850	HSIP (Sectio n 148)	Rural Local Road or Street	0	0	County Highwa y Agency	Minimizin g the conseque nces of leaving the road	Local Roads initiative Program

2013 Tennessee Hig

Loudon Co. SR-95	Roadway Roadway - other	0.84 Mile s	6800	6800	HSIP (Sectio n 148)	Rural Major Collector	6740	45	State Highwa y Agency	Minimizin g the conseque nces of leaving the road	Road Safety Audit
Macon Co. SR-10	Roadway Roadway - other	5.58 Mile s	141000	141000	HSIP (Sectio n 148)	Rural Minor Arterial	4270	55	State Highwa Y Agency	Minimizin g the conseque nces of leaving the road	Road Safety Audit
Macon Co. SR-10	Roadway Roadway - other	0.02 Mile s	50000	45000	HSIP (Sectio n 148)	Rural Major Collector	1114 0	35	State Highwa Y Agency	Minimizin g the conseque nces of leaving the road	Road Safety Audit
Macon Co. SR-151	Roadway Roadway - other	2.59 Mile s	8000	8000	HSIP (Sectio n 148)	Rural Minor Arterial	410	45	State Highwa Y Agency	Minimizin g the conseque nces of leaving the road	Road Safety Audit
Madison Co. SR-1	Roadway Roadway - other	4.11 Mile	59000	59000	HSIP (Sectio	Rural Minor	7080	55	State Highwa Y	Minimizin g the conseque	Road Safety Audit

		S			n 148)	Arterial			Agency	nces of leaving the road	
Madison Co. SR-1	Roadway Roadway - other	4.54 Mile s	143000	143000	HSIP (Sectio n 148)	Urban Minor Arterial	8850	30	State Highwa y Agency	Minimizin g the conseque nces of leaving the road	Road Safety Audit
Madison Co. SR-223	Roadway Roadway - other	11.4 Mile s	162506	162506	HSIP (Sectio n 148)	Rural Major Collector	6610	45	State Highwa Y Agency	Minimizin g the conseque nces of leaving the road	Road Safety Audit
Madison Co. SR-5	Roadway Roadway - other	0.08 Mile s	20000	18000	HSIP (Sectio n 148)	Urban Minor Arterial	2562 0	40	State Highwa Y Agency	Minimizin g the conseque nces of leaving the road	Road Safety Audit
Madison Co. SR-1	Roadway Roadway - other	1.55 Mile s	16860. 24	16860. 24	HSIP (Sectio n 148)	Urban Principal Arterial - Other	2125 0	50	State Highwa Y Agency	Minimizin g the conseque nces of leaving	Road Safety Audit

										the road	
Madison Co. SR-186	Roadway Roadway - other	2.87 Mile s	1032.0 1	1032.0 1	HSIP (Sectio n 148)	Urban Principal Arterial - Other	4200 0	55	State Highwa y Agency	Minimizin g the conseque nces of leaving the road	Road Safety Audit
Madison Co SR-5	Roadway Roadway - other	7.57 Mile s	68875. 84	68875. 84	HSIP (Sectio n 148)	Urban Minor Arterial	2011 0	40	State Highwa Y Agency	Minimizin g the conseque nces of leaving the road	Road Safety Audit
Marion Co. SR-156	Roadway Roadway - other	0.1 Mile s	18456	17956	HSIP (Sectio n 148)	Rural Major Collector	1300	45	State Highwa Y Agency	Minimizin g the conseque nces of leaving the road	Road Safety Audit
Marion Co. SR-2	Roadway Roadway - other	6.21 Mile s	69676	69676	HSIP (Sectio n 148)	Rural Major Collector	570	55	State Highwa Y Agency	Minimizin g the conseque nces of leaving the road	Road Safety Audit

Marion Co.	Roadway Roadway -	6.48	130000	13000	HSIP	Rural	3840	55	State	Minimizin	Road Safety
SR-2	other	Mile s			(Sectio n 148)	Major Collector			Highwa Y Agency	g the conseque nces of leaving the road	Audit
Marion Co. SR-28	Roadway Roadway - other	1.8 Mile s	98170	88353	HSIP (Sectio n 148)	Rural Principal Arterial - Other	8220	55	State Highwa Y Agency	Minimizin g the conseque nces of leaving the road	Road Safety Audit
Marion Co. I- 24	Roadway Roadway - other	0 Mile s	98170	88353	HSIP (Sectio n 148)	Rural Principal Arterial - Interstat e	3351 0	55	State Highwa Y Agency	Minimizin g the conseque nces of leaving the road	Road Safety Audit
Marshall Co. SR-129	Roadway Roadway - other	6.2 Mile s	88000	88000	HSIP (Sectio n 148)	Rural Major Collector	900	45	State Highwa Y Agency	Minimizin g the conseque nces of leaving the road	Road Safety Audit
Marshall Co. SR-272	Roadway Roadway - other	9.68 Mile	5902.2	5902.2	HSIP (Sectio	Rural Major	1720	45	State Highwa Y	Minimizin g the conseque	Road Safety Audit

		S			n 148)	Collector			Agency	nces of leaving the road	
Maury Co. SR-247	Roadway Roadway - other	1.38 Mile s	5000	4500	HSIP (Sectio n 148)	Rural Major Collector	2270	35	State Highwa Y Agency	Minimizin g the conseque nces of leaving the road	Road Safety Audit
Maury Co. 6000	Roadway Roadway - other	0 Mile s	5000	4500	HSIP (Sectio n 148)	Rural Local Road or Street	0	0	County Highwa Y Agency	Minimizin g the conseque nces of leaving the road	Local Roads initiative Program
Maury Co. SR-243	Roadway Roadway - other	5.44 Mile s	29000	26100	HSIP (Sectio n 148)	Urban Minor Arterial	9570	55	State Highwa Y Agency	Minimizin g the conseque nces of leaving the road	Road Safety Audit
Maury Co. SR-396	Roadway Roadway - other	0.75 Mile s	5000	4500	HSIP (Sectio n 148)	Urban Principal Arterial - Other Freeways and	2169 0	55	State Highwa y Agency	Minimizin g the conseque nces of leaving	Road Safety Audit

						Expressw ays				the road	
Maury Co. SR-99	Roadway Roadway - other	4.04 Mile s	68000	61200	HSIP (Sectio n 148)	Rural Minor Arterial	9720	55	State Highwa Y Agency	Minimizin g the conseque nces of leaving the road	Road Safety Audit
Maury Co. SR-50	Roadway Roadway - other	4.25 Mile s	62558	56302	HSIP (Sectio n 148)	Rural Minor Arterial	5870	55	State Highwa Y Agency	Minimizin g the conseque nces of leaving the road	Road Safety Audit
Maury Co. SR-7	Roadway Roadway - other	9.92 Mile s	20479	18431	HSIP (Sectio n 148)	Rural Minor Arterial	3100	55	State Highwa Y Agency	Minimizin g the conseque nces of leaving the road	Road Safety Audit
Maury Co. 1914	Roadway Roadway - other	7 Mile s	5000	4500	HSIP (Sectio n 148)	Rural Minor Collector	370	45	County Highwa Y Agency	Minimizin g the conseque nces of leaving the road	Road Safety Audit

Maury Co. 0A125	Roadway Roadway - other	2.37 Mile s	20000	18000	HSIP (Sectio n 148)	Urban Local Road or Street	0	0	County Highwa Y Agency	Minimizin g the conseque nces of leaving the road	Road Safety Audit
McMinn Co. 5400	Roadway Roadway - other	0 Mile s	218720	218720	HSIP (Sectio n 148)	Rural Local Road or Street	0	0	County Highwa y Agency	Minimizin g the conseque nces of leaving the road	Local Roads initiative Program
McMinn Co. SR-2	Roadway Roadway - other	0.1 Mile s	95700	86130	HSIP (Sectio n 148)	Rural Minor Arterial	6350	55	State Highwa Y Agency	Minimizin g the conseque nces of leaving the road	Road Safety Audit
McMinn Co. SR-305	Roadway Roadway - other	2.12 Mile s	35600. 69	35600. 69	HSIP (Sectio n 148)	Urban Minor Arterial	7790	55	State Highwa Y Agency	Minimizin g the conseque nces of leaving the road	Road Safety Audit
McMinn Co. 3674	Roadway Roadway - other	0.15 Mile	80000	72000	HSIP (Sectio	Urban Minor	2410	30	County Highwa Y	Minimizin g the conseque	Road Safety Audit

		S			n 148)	Arterial			Agency	nces of leaving the road	
McMinn Co. SR-163	Roadway Roadway - other	5.61 Mile s	48929	48929	HSIP (Sectio n 148)	Rural Major Collector	4010	55	State Highwa y Agency	Minimizin g the conseque nces of leaving the road	Road Safety Audit
McMinn Co. SR-2	Roadway Roadway - other	7.19 Mile s	176377	176377	HSIP (Sectio n 148)	Rural Minor Arterial	4990	35	State Highwa Y Agency	Minimizin g the conseque nces of leaving the road	Road Safety Audit
McMinn Co. SR-33	Roadway Roadway - other	4.89 Mile s	16996	16996	HSIP (Sectio n 148)	Rural Principal Arterial - Other	4230	55	State Highwa y Agency	Minimizin g the conseque nces of leaving the road	Road Safety Audit
McNairy Co. SR-22	Roadway Roadway - other	2.78 Mile s	48000	48000	HSIP (Sectio n 148)	Rural Minor Arterial	1030	45	State Highwa Y Agency	Minimizin g the conseque nces of leaving	Road Safety Audit

										the road	
McNairy Co. SR-5	Roadway Roadway - other	3.8 Mile s	14800	14800	HSIP (Sectio n 148)	Rural Principal Arterial - Other	9870	65	State Highwa Y Agency	Minimizin g the conseque nces of leaving the road	Road Safety Audit
Meigs Co. SR-58	Roadway Roadway - other	4.52 Mile s	95000	95000	HSIP (Sectio n 148)	Rural Minor Arterial	1190	55	State Highwa Y Agency	Minimizin g the conseque nces of leaving the road	Road Safety Audit
Monroe Co. 1241	Roadway Roadway - other	0 Mile s	5000	4500	HSIP (Sectio n 148)	Rural Minor Collector	2920	30	State Highwa Y Agency	Minimizin g the conseque nces of leaving the road	Road Safety Audit
Monroe Co. 1241	Roadway Roadway - other	0 Mile s	5000	4500	HSIP (Sectio n 148)	Rural Minor Collector	6900	30	State Highwa y Agency	Minimizin g the conseque nces of leaving the road	Road Safety Audit

Monroe Co.	Roadway Roadway -	22.1	20000	18000	HSIP	Rural	3780	40	State	Minimizin	Road Safety
SR-360	other	2			(Sectio	Major			Highwa	g the	Audit
		Mile			n 148)	Collector			у	conseque	
		s							Agency	nces of	
										leaving	
										the road	
Monroe Co	Roadway Roadway -	7.03	68000	68000	HSIP	Rural	2350	45	State	Minimizin	Road Safety
SR-39	other	Mile			(Sectio	Minor			Highwa	g the	Audit
		s			n 148)	Arterial			у	conseque	
									Agency	nces of	
										leaving	
										the road	
Monroe Co	Roadway Roadway -	0.24	454278	408850	HSIP	Rural	1008	55	State	Minimizin	Road Safety
SR-68	other	Mile	434278	400050	(Sectio	Minor	0	55	Highwa	g the	Audit
511-00	other	S			n 148)	Arterial	U		y	conseque	Addit
		5			11 140)	Artendi			y Agency	nces of	
									Agency	leaving	
										the road	
										the road	
Monroe Co.	Roadway Roadway -	0.04	426100	383490	HSIP	Rural	1219	45	State	Minimizin	Road Safety
SR-33	other	Mile			(Sectio	Principal	0		Highwa	g the	Audit
		s			n 148)	Arterial -			у	conseque	
						Other			Agency	nces of	
										leaving	
										the road	
Monroe, SR-	Roadway Pavement	1.62	31500	31500	HSIP	Rural	1484	45	State	Keeping	Road Safety
33	surface - miscellaneous	Mile			(Sectio	Principal	0		Highwa	vehicles	Audit
						Arterial -			у	in the	

		S			n 148)	Other			Agency	roadway	
Montgomery , SR-112	Roadway Roadway - other	0.1 Mile s	18000	20000	HSIP (Sectio n 148)	Urban Minor Arterial	2182 0	45	State Highwa Y Agency	Minimizin g the conseque nces of leaving the road	Road Safety Audit
Montgomery , SR-12	Roadway Roadway - other	5.3 Mile s	2787	2787	HSIP (Sectio n 148)	Rural Minor Arterial	3470	55	State Highwa Y Agency	Minimizin g the conseque nces of leaving the road	Road Safety Audit
Montgomery , SR-12	Roadway Pavement surface - miscellaneous	3.13 Mile s	50400	56000	HSIP (Sectio n 148)	Urban Minor Arterial	5930	50	State Highwa Y Agency	Keeping vehicles in the roadway	Road Safety Audit
Montgomery , SR-13	Roadway Roadway - other	0 Mile s	297005	307330	HSIP (Sectio n 148)	Urban Minor Arterial	7260	55	State Highwa Y Agency	Minimizin g the conseque nces of leaving the road	Road Safety Audit
Montgomery , 01861	Roadway Roadway - other	7.09 Mile	18000	20000	HSIP (Sectio	Rural Minor	920	45	County Highwa Y	Minimizin g the conseque	Road Safety Audit

Montgomery , SR-233	Roadway Pavement surface - miscellaneous	s 9.01 Mile s	13000	13000	n 148) HSIP (Sectio n 148)	Collector Rural Major Collector	1200	40	Agency State Highwa y Agency	nces of leaving the road Keeping vehicles in the roadway	Road Safety Audit
Montgomery , SR-76	Roadway Roadway - other	0.4 Mile s	151241	168046	HSIP (Sectio n 148)	Urban Principal Arterial - Other	2285 0	55	State Highwa y Agency	Minimizin g the conseque nces of leaving the road	Road Safety Audit
Montgomery , SR-374	Roadway Roadway - other	0 Mile s	615278	683642	HSIP (Sectio n 148)	Urban Principal Arterial - Other	1344 0	50	State Highwa y Agency	Minimizin g the conseque nces of leaving the road	Road Safety Audit
Montgomery , SR-112	Roadway Pavement surface - miscellaneous	0.77 Mile s	83065	92295	HSIP (Sectio n 148)	Urban Minor Arterial	1237 0	40	State Highwa y Agency	Keeping vehicles in the roadway	Road Safety Audit
Montgomery , SR-12	Roadway Pavement surface - miscellaneous	4.24 Mile	13779	13779	HSIP (Sectio	Urban Principal Arterial -	3083 0	40	State Highwa Y	Keeping vehicles in the	Road Safety Audit

		S			n 148)	Other			Agency	roadway	
Montgomery , SR-13	Roadway Pavement surface - miscellaneous	11.3 8 Mile s	123515	123515	HSIP (Sectio n 148)	Rural Major Collector	1750	50	State Highwa y Agency	Keeping vehicles in the roadway	Road Safety Audit
Montgomery , 00839	Roadway Roadway - other	15.8 7 Mile s	18000	20000	HSIP (Sectio n 148)	Rural Minor Collector	680	45	County Highwa Y Agency	Minimizin g the conseque nces of leaving the road	Road Safety Audit
Moore, SR- 130	Roadway Pavement surface - miscellaneous	2.86 Mile s	48123	48123	HSIP (Sectio n 148)	Rural Major Collector	1060	50	State Highwa Y Agency	Keeping vehicles in the roadway	Road Safety Audit
Moore, SR- 50	Roadway Pavement surface - miscellaneous	7.41 Mile s	26123	26123	HSIP (Sectio n 148)	Rural Major Collector	1630	45	State Highwa y Agency	Keeping vehicles in the roadway	Road Safety Audit
Morgan, SR- 116	Roadway Roadway - other	15.9 5 Mile s	18000	20000	HSIP (Sectio n 148)	Rural Major Collector	1720	45	State Highwa Y Agency	Minimizin g the conseque nces of leaving the road	Road Safety Audit

Morgan, SR-	Roadway Roadway -	0	98100	109000	HSIP	Rural	4540	55	State	Minimizin	Road Safety
29	other	Mile			(Sectio	Principal			Highwa	g the	Audit
		S			n 148)	Arterial -			у	conseque	
						Other			Agency	nces of	
										leaving	
										the road	
Morgan, SR-	Roadway Pavement	3.66	48062	48062	HSIP	Rural	3760	55	State	Keeping	Road Safety
29	surface - miscellaneous	Mile			(Sectio	Principal			Highwa	vehicles	Audit
		S			n 148)	Arterial -			у	in the	
						Other			Agency	roadway	
Obion, SR-21	Roadway Roadway -	0	18000	20000	HSIP	Rural	830	40	State	Minimizin	Road Safety
	other	Mile			(Sectio	Major			Highwa	g the	Audit
		S			n 148)	Collector			у	conseque	
									Agency	nces of	
										leaving	
										the road	
Obion, SR-22	Roadway Pavement	3.1	176383	195981	HSIP	Rural	4470	70	State	Keeping	Road Safety
	surface - miscellaneous	Mile			(Sectio	Principal			Highwa	vehicles	Audit
		S			n 148)	Arterial -			у	in the	
						Other			Agency	roadway	
Obion, SR-5	Roadway Pavement	8.45	123676	123676	HSIP	Rural	4130	35	State	Keeping	Road Safety
	surface - miscellaneous	Mile			(Sectio	Minor			Highwa	vehicles	Audit
		s			n 148)	Arterial			у	in the	
									Agency	roadway	
Obion, SR-3	Roadway Pavement	4.9	155250	172500	HSIP	Urban	9880	35	State	Keeping	Road Safety
		Mile			(Sectio	Principal			Highwa	vehicles	

	surface - miscellaneous	S			n 148)	Arterial - Other			y Agency	in the roadway	Audit
Obion, SR-3	Roadway Pavement surface - miscellaneous	7.5 Mile s	30516	30516	HSIP (Sectio n 148)	Rural Principal Arterial - Other	1048 0	55	State Highwa Y Agency	Keeping vehicles in the roadway	Road Safety Audit
Obion, SR-3	Roadway Pavement surface - miscellaneous	3.95 Mile s	2133	2133	HSIP (Sectio n 148)	Rural Principal Arterial - Other	8500	70	State Highwa Y Agency	Keeping vehicles in the roadway	Road Safety Audit
Overton, SR- 111	Roadway Pavement surface - miscellaneous	3.47 Mile s	98347	109274	HSIP (Sectio n 148)	Rural Principal Arterial - Other	1299 0	65	State Highwa Y Agency	Keeping vehicles in the roadway	Road Safety Audit
Overton, SR- 293	Roadway Pavement surface - miscellaneous	6.59 Mile s	2994	2994	HSIP (Sectio n 148)	Rural Major Collector	2330	40	State Highwa Y Agency	Keeping vehicles in the roadway	Road Safety Audit
Overton, SR- 294	Roadway Pavement surface - miscellaneous	9.67 Mile s	89470	89470	HSIP (Sectio n 148)	Rural Major Collector	1110	45	State Highwa Y Agency	Keeping vehicles in the roadway	Road Safety Audit
Perry	Roadway Roadway - other	0 Mile	4500	5000	HSIP (Sectio	Rural Major	0	55	County Highwa Y	Minimizin g the conseque	Local Roads initiative

		S			n 148)	Collector			Agency	nces of leaving the road	Program
Perry, SR- 100	Roadway Pavement surface - miscellaneous	4.08 Mile s	1762	1762	HSIP (Sectio n 148)	Rural Minor Arterial	580	55	State Highwa y Agency	Keeping vehicles in the roadway	Road Safety Audit
Polk, SR-123	Roadway Pavement surface - miscellaneous	1.26 Mile s	15000	15000	HSIP (Sectio n 148)	Rural Major Collector	710	55	State Highwa Y Agency	Keeping vehicles in the roadway	Road Safety Audit
Polk, SR-163	Roadway Pavement surface - miscellaneous	0.92 Mile s	23000	23000	HSIP (Sectio n 148)	Rural Major Collector	1630	55	State Highwa Y Agency	Keeping vehicles in the roadway	Road Safety Audit
Polk, SR-68	Roadway Pavement surface - miscellaneous	2.02 Mile s	69000	69000	HSIP (Sectio n 148)	Rural Minor Arterial	2270	45	State Highwa Y Agency	Keeping vehicles in the roadway	Road Safety Audit
Polk, SR-33	Roadway Pavement surface - miscellaneous	1.42 Mile s	145254	161394	HSIP (Sectio n 148)	Rural Principal Arterial - Other	8530	55	State Highwa Y Agency	Keeping vehicles in the roadway	Road Safety Audit
Polk, SR-40	Roadway Pavement	1.8 Mile	70916	70916	HSIP (Sectio	Rural Principal	6700	45	State Highwa	Keeping vehicles	Road Safety

	surface - miscellaneous	S			n 148)	Arterial - Other			y Agency	in the roadway	Audit
Putnam, SR- 135	Roadway Roadway - other	0 Mile s	18000	20000	HSIP (Sectio n 148)	Rural Major Collector	1077 0	45	State Highwa Y Agency	Minimizin g the conseque nces of leaving the road	Road Safety Audit
Putnam, SR- 136	Roadway Pavement surface - miscellaneous	2.07 Mile s	26000	26000	HSIP (Sectio n 148)	Rural Major Collector	5360	45	State Highwa Y Agency	Keeping vehicles in the roadway	Road Safety Audit
Putnam, SR- 141	Roadway Pavement surface - miscellaneous	3.41 Mile s	59000	59000	HSIP (Sectio n 148)	Rural Major Collector	930	45	State Highwa Y Agency	Keeping vehicles in the roadway	Road Safety Audit
Putnam, SR- 290	Roadway Pavement surface - miscellaneous	4.21 Mile s	140400	156000	HSIP (Sectio n 148)	Rural Major Collector	1052 0	55	State Highwa Y Agency	Keeping vehicles in the roadway	Road Safety Audit
Putnam, SR- 56	Roadway Pavement surface - miscellaneous	0.54 Mile s	16200	18000	HSIP (Sectio n 148)	Rural Minor Arterial	4100	55	State Highwa Y Agency	Keeping vehicles in the roadway	Road Safety Audit

Putnam, SR-	Roadway Pavement	2.2	71000	71000	HSIP	Rural	1383	65	State	Keeping	Road Safety
111	surface - miscellaneous	Mile			(Sectio	Principal	0		Highwa	vehicles	Audit
		S			n 148)	Arterial -			y A source (in the	
						Other			Agency	roadway	
Putnam, SR-	Roadway Pavement	2.29	4352	4835	HSIP	Other	2154	65	State	Keeping	Road Safety
111	surface - miscellaneous	Mile			(Sectio		0		Highwa	vehicles	Audit
		S			n 148)				У	in the	
									Agency	roadway	
Region 1, FRI	Roadway Roadway -	0	103096	97296	HSIP	Other	0	0	State	Minimizin	Fatality
	other	Mile			(Sectio				Highwa	g the	Reduction
		S			n 148)				У	conseque	Initiative
									Agency	nces of	
										leaving	
										the road	
Region 1,	Roadway Roadway -	0	109620	121800	HSIP	Other	0	0	State	Minimizin	Intersection
District 1042	other	Mile			(Sectio				Highwa	g the	Action Plan
		S			n 148)				У	conseque	
									Agency	nces of	
										leaving	
										the road	
Region 1,	Roadway Roadway -	0	191430	212700	HSIP	Other	0	0	State	Minimizin	Intersection
District 1043	other	Mile			(Sectio				Highwa	g the	Action Plan
		S			n 148)				У	conseque	
									Agency	nces of	
										leaving	
										the road	

Region 1, District 1044	Roadway Roadway - other	0 Mile s	67005	74450	HSIP (Sectio n 148)	Other	0	0	State Highwa Y Agency	Minimizin g the conseque nces of leaving the road	Intersection Action Plan
Region 1, Distrct 1051	Roadway Roadway - other	0 Mile s	173835	193150	HSIP (Sectio n 148)	Other	0	0	State Highwa y Agency	Minimizin g the conseque nces of leaving the road	Intersection Action Plan
Region 1, HSSI	Roadway Pavement surface - high friction surface	0 Mile s	180000	200000	HSIP (Sectio n 148)	Other	0	0	State Highwa Y Agency	Keeping vehicles in the roadway	High Friction Surface Safety Initiative
Region 1, Various RT	Roadway Roadway - other	0 Mile s	423000	470000	HSIP (Sectio n 148)	Other	0	0	State Highwa Y Agency	Minimizin g the conseque nces of leaving the road	Road Safety Audit
Region 1	Roadside Barrier - cable	0 Mile s	31610	35122	HSIP (Sectio n 148)	Other	0	0	State Highwa Y Agency	Reducing head-on and across- median	Safety Program to Reduce Cross Median Crashes and

										crashes	Severity
Region 1, Various RT	Roadway Roadway - other	0 Mile s	45900	51000	HSIP (Sectio n 148)	Other	0	0	State Highwa Y Agency	Minimizin g the conseque nces of leaving the road	Road Safety Audit
Region 1, District 1031	Roadway Roadway - other	0 Mile s	30645	34050	HSIP (Sectio n 148)	Other	0	0	State Highwa Y Agency	Minimizin g the conseque nces of leaving the road	Intersection Action Plan
Region 1, District 1032	Roadway Roadway - other	0 Mile s	110160	122400	HSIP (Sectio n 148)	Other	0	0	State Highwa Y Agency	Minimizin g the conseque nces of leaving the road	Intersection Action Plan
Region 1, District 1034	Roadway Roadway - other	0 Mile s	88965	98850	HSIP (Sectio n 148)	Other	0	0	State Highwa y Agency	Minimizin g the conseque nces of leaving the road	Intersection Action Plan

Region 1, District 1041	Roadway Roadway - other	0 Mile s	13905	15450	HSIP (Sectio n 148)	Other	0	0	State Highwa Y Agency	Minimizin g the conseque nces of leaving the road	Intersection Action Plan
Region 2, District 2039	Roadway Roadway - other	0 Mile s	4500	5000	HSIP (Sectio n 148)	Other	0	0	State Highwa Y Agency	Minimizin g the conseque nces of leaving the road	RoadwayDep arture Action Plan
Region 2, HSSI	Roadway Pavement surface - high friction surface	0 Mile s	180000	200000	HSIP (Sectio n 148)	Other	0	0	State Highwa Y Agency	Keeping vehicles in the roadway	High Friction Surface Safety Initiative
Region 2, Various RT	Roadway Roadway - other	0 Mile s	135000	150000	HSIP (Sectio n 148)	Other	0	0	State Highwa Y Agency	Minimizin g the conseque nces of leaving the road	Road Safety Audit
Region 2	Roadside Barrier - cable	0 Mile s	2324	2583	HSIP (Sectio n 148)	Other	0	0	State Highwa Y Agency	Reducing head-on and across- median	Safety Program to Reduce Cross Median Crashes and

										crashes	Severity
Region 3, IAP	Roadway Roadway - other	0 Mile s	18000	20000	HSIP (Sectio n 148)	Other	0	0	State Highwa Y Agency	Minimizin g the conseque nces of leaving the road	Intersection Action Plan
Region 3, FRI	Roadway Roadway - other	0 Mile s	485500	486000	HSIP (Sectio n 148)	Other	0	0	State Highwa Y Agency	Minimizin g the conseque nces of leaving the road	Fatality Reduction Initiative
Region 3, HSSI	Roadway Pavement surface - high friction surface	0 Mile s	180000	200000	HSIP (Sectio n 148)	Other	0	0	State Highwa Y Agency	Keeping vehicles in the roadway	High Friction Surface Safety Initiative
Region 3	Roadside Barrier - cable	0 Mile s	26231	29145	HSIP (Sectio n 148)	Other	0	0	State Highwa Y Agency	Minimizin g the conseque nces of leaving the road	Safety Program to Reduce Cross Median Crashes and Severity
Region 3, Various RT	Roadway Roadway - other	0 Mile	611602	679559	HSIP (Sectio	Other	0	0	State Highwa Y	Minimizin g the conseque	Road Safety Audit

		S			n 148)				Agency	nces of leaving the road	
Region 3	Roadside Barrier - cable	0 Mile s	383370	383370	HSIP (Sectio n 148)	Other	0	0	State Highwa y Agency	Minimizin g the conseque nces of leaving the road	Safety Program to Reduce Cross Median Crashes and Severity
Region 3, District 3034	Roadway Roadway - other	0 Mile s	96525	107250	HSIP (Sectio n 148)	Other	0	0	State Highwa Y Agency	Minimizin g the conseque nces of leaving the road	Intersection Action Plan
Region 3, District 3043	Roadway Roadway - other	0 Mile s	83700	93000	HSIP (Sectio n 148)	Other	0	0	State Highwa y Agency	Minimizin g the conseque nces of leaving the road	Intersection Action Plan
Region 3, District 3044	Roadway Roadway - other	0 Mile s	218545	223245	HSIP (Sectio n 148)	Other	0	0	State Highwa Y Agency	Minimizin g the conseque nces of leaving	Intersection Action Plan

										the road	
Region 3, District 3053	Roadway Roadway - other	0 Mile s	114075	126750	HSIP (Sectio n 148)	Other	0	0	State Highwa Y Agency	Minimizin g the conseque nces of leaving the road	Intersection Action Plan
Region 3, District 3055	Roadway Roadway - other	0 Mile s	202500	225000	HSIP (Sectio n 148)	Other	0	0	State Highwa Y Agency	Minimizin g the conseque nces of leaving the road	Intersection Action Plan
Region 3, District 3031	Roadway Roadway - other	0 Mile s	152280	169200	HSIP (Sectio n 148)	Other	0	0	State Highwa Y Agency	Minimizin g the conseque nces of leaving the road	Intersection Action Plan
Region 3, District 3054	Roadway Roadway - other	0 Mile s	84240	93600	HSIP (Sectio n 148)	Other	0	0	State Highwa y Agency	Minimizin g the conseque nces of leaving the road	Intersection Action Plan

Region 4	Roadside Barrier - cable	0 Mile s	180000	180000	HSIP (Sectio n 148)	Other	0	0	State Highwa Y Agency	Reducing head-on and across- median crashes	Safety Program to Reduce Cross Median Crashes and Severity
Region 4, District 4041	Roadway Roadway - other	0 Mile s	6210	6900	HSIP (Sectio n 148)	Other	0	0	State Highwa Y Agency	Minimizin g the conseque nces of leaving the road	RoadwayDep arture Action Plan
Region 4, FRI	Roadway Roadway - other	0 Mile s	4500	5000	HSIP (Sectio n 148)	Other	0	0	State Highwa Y Agency	Minimizin g the conseque nces of leaving the road	Fatality Reduction Initiative
Region 4, HSSI	Roadway Roadway - other	0 Mile s	180000	200000	HSIP (Sectio n 148)	Other	0	0	State Highwa Y Agency	Minimizin g the conseque nces of leaving the road	High Friction Surface Safety Initiative
Region 4, Various RT	Roadway Roadway - other	0 Mile	142606	158452	HSIP (Sectio	Other	0	0	State Highwa Y	Minimizin g the conseque	Road Safety Audit

		S			n 148)				Agency	nces of leaving the road	
Rhea	Roadway Roadway - other	0 Mile s	36000	40000	HSIP (Sectio n 148)	Other	0	0	State Highwa y Agency	Minimizin g the conseque nces of leaving the road	Local Roads initiative Program
Rhea, SR-30	Roadway Pavement surface - miscellaneous	4.28 Mile s	5232	5814	HSIP (Sectio n 148)	Rural Minor Arterial	8200	45	State Highwa y Agency	Keeping vehicles in the roadway	Road Safety Audit
Rhea, SR-30	Roadway Pavement surface - miscellaneous	4.46 Mile s	66000	66000	HSIP (Sectio n 148)	Rural Minor Arterial	8200	45	State Highwa y Agency	Keeping vehicles in the roadway	Road Safety Audit
Roane, SR-1	Roadway Pavement surface - miscellaneous	5.12 Mile s	30000	30000	HSIP (Sectio n 148)	Other	9790	55	State Highwa y Agency	Keeping vehicles in the roadway	Road Safety Audit
Roane, SR-29	Roadway Roadway - other	0.03 Mile s	4500	5000	HSIP (Sectio n 148)	Urban Minor Arterial	9080	55	State Highwa Y Agency	Minimizin g the conseque nces of leaving	Road Safety Audit

										the road	
Roane, SR-72	Roadway Pavement surface - miscellaneous	7.62 Mile s	94000	94000	HSIP (Sectio n 148)	Rural Minor Arterial	1920	45	State Highwa Y Agency	Keeping vehicles in the roadway	Road Safety Audit
Roane, SR-95	Roadway Pavement surface - miscellaneous	5.78 Mile s	41000	41000	HSIP (Sectio n 148)	Urban Principal Arterial - Other	6620	55	State Highwa Y Agency	Keeping vehicles in the roadway	Road Safety Audit
Robertson, SR-11	Roadway Pavement surface - miscellaneous	5.08 Mile s	54000	54000	HSIP (Sectio n 148)	Rural Minor Arterial	2310	45	State Highwa Y Agency	Keeping vehicles in the roadway	Road Safety Audit
Robertson, SR-257	Roadway Roadway - other	7.93 Mile s	450000	500000	HSIP (Sectio n 148)	Rural Minor Collector	2440	55	State Highwa Y Agency	Minimizin g the conseque nces of leaving the road	Road Safety Audit
Robertson, SR-49	Roadway Roadway - other	0.31 Mile s	4770	5300	HSIP (Sectio n 148)	Rural Minor Arterial	8630	50	State Highwa Y Agency	Minimizin g the conseque nces of leaving the road	Road Safety Audit

Robertson,	Roadway Pavement	4.76	44000	44000	HSIP	Rural	850	55	State	Keeping	Road Safety
SR-76	surface - miscellaneous	Mile			(Sectio	Minor			Highwa	vehicles	Audit
		S			n 148)	Arterial			y	in the	
		Ū			,	7			, Agency	roadway	
									7.50107	rouunuy	
Rutherford,	Roadway Roadway -	4.77	4500	5000	HSIP	Rural	7430	40	State	Minimizin	Road Safety
SR-266	other	Mile			(Sectio	Major			Highwa	g the	Audit
		s			n 148)	Collector			y	conseque	
									Agency	nces of	
										leaving	
										the road	
Rutherford,	Roadway Roadway -	0	34500	35000	HSIP	Rural	6880	55	State	Minimizin	Road Safety
SR-99	other	Mile			(Sectio	Major			Highwa	g the	Audit
		s			n 148)	Collector			у	conseque	
									Agency	nces of	
										leaving	
										the road	
Rutherford,	Roadway Roadway -	9.95	837000	930000	HSIP	Rural	3650	45	State	Minimizin	Road Safety
SR-99	other	Mile			(Sectio	Major			Highwa	g the	Audit
		s			n 148)	Collector			У	conseque	
									Agency	nces of	
										leaving	
										the road	
Rutherford,	Roadway Roadway -	0	18000	20000	HSIP	Urban	7061	70	State	Minimizin	Road Safety
I-24	other	Mile	10000	20000	(Sectio	Principal	0	70	Highwa	g the	Audit
1-24	oulu	s			n 148)	Arterial -			-	conseque	Addit
		3			11 140)	Interstat			y Agoncy	nces of	
						merstat			Agency		
										leaving	

2013 Tennessee Highway Safety

						е				the road	
Rutherford, SR-268	Roadway Pavement surface - miscellaneous	4.3 Mile s	194549	216165	HSIP (Sectio n 148)	Other	1143 0	40	State Highwa Y Agency	Keeping vehicles in the roadway	Road Safety Audit
Scott, SR-29	Roadway Pavement surface - miscellaneous	4.02 Mile s	10841	10841	HSIP (Sectio n 148)	Rural Principal Arterial - Other	1251 0	45	State Highwa Y Agency	Keeping vehicles in the roadway	Road Safety Audit
Sequatchie, SR-28	Roadway Pavement surface - miscellaneous	3.24 Mile s	45000	45000	HSIP (Sectio n 148)	Rural Principal Arterial - Other	4530	45	State Highwa Y Agency	Keeping vehicles in the roadway	Road Safety Audit
Sequatchie	Roadway Roadway - other	0 Mile s	36000	40000	HSIP (Sectio n 148)	Other	0	0	State Highwa Y Agency	Minimizin g the conseque nces of leaving the road	Local Roads initiative Program
Sevier, 02480	Roadway Roadway - other	0.1 Mile s	78975	87750	HSIP (Sectio n 148)	Rural Minor Collector	2380	30	County Highwa y Agency	Minimizin g the conseque nces of leaving the road	Road Safety Audit

Sevier, SR- 139	Intersection geometry Intersection geometrics - miscellaneous/other/u nspecified	0.01 Mile s	22343	24826	HSIP (Sectio n 148)	Rural Major Collector	2000	40	State Highwa y Agency	Improving the design and operation of highway intersecti ons	Road Safety Audit
Sevier, SR- 338	Intersection geometry Intersection geometrics - miscellaneous/other/u nspecified	1.68 Mile s	18000	20000	HSIP (Sectio n 148)	Urban Minor Arterial	1327 0	45	State Highwa Y Agency	Improving the design and operation of highway intersecti ons	Road Safety Audit
Sevier, SR-35	Roadway Roadway - other	0.35 Mile s	486090	540100	HSIP (Sectio n 148)	Rural Minor Arterial	9890	55	State Highwa y Agency	Minimizin g the conseque nces of leaving the road	Road Safety Audit
Sevier, SR-35	Roadway Pavement surface - miscellaneous	1.72 Mile s	4337	4337	HSIP (Sectio n 148)	Urban Principal Arterial -	9380	45	State Highwa Y	Keeping vehicles in the	Road Safety Audit

						Other			Agency	roadway	
Sevier, SR- 416	Roadway Pavement surface - miscellaneous	9.28 Mile s	13000	13000	HSIP (Sectio n 148)	Rural Major Collector	3500	40	State Highwa y Agency	Keeping vehicles in the roadway	Road Safety Audit
Sevier, Various RT	Roadway Roadway - other	0 Mile s	208000	208000	HSIP (Sectio n 148)	Other	0	0	State Highwa Y Agency	Minimizin g the conseque nces of leaving the road	Local Roads initiative Program
Sevier, SR-73	Roadway Pavement surface - miscellaneous	1.25 Mile s	38650	38650	HSIP (Sectio n 148)	Rural Minor Arterial	6680	45	State Highwa Y Agency	Keeping vehicles in the roadway	Road Safety Audit
Sevier, SR-71	Roadway Pavement surface - miscellaneous	0.87 Mile s	6892	7658	HSIP (Sectio n 148)	Rural Principal Arterial - Other	3353 0	35	State Highwa y Agency	Keeping vehicles in the roadway	Road Safety Audit
Shelby, 00803	Roadway Roadway - other	0 Mile s	18000	20000	HSIP (Sectio n 148)	Urban Minor Arterial	1131 0	45	State Highwa Y Agency	Minimizin g the conseque nces of leaving the road	Road Safety Audit

Shelby, SR-1	Roadway Roadway - other	0 Mile s	410400	456000	HSIP (Sectio n 148)	Rural Minor Arterial	8480	50	State Highwa y Agency	Minimizin g the conseque nces of leaving the road	Road Safety Audit
Shelby, SR- 176	Roadway Roadway - other	0.01 Mile s	42478	47198	HSIP (Sectio n 148)	Urban Principal Arterial - Other	2064 0	45	State Highwa y Agency	Improving the design and operation of highway intersecti ons	Road Safety Audit
Shelby, SR- 177	Roadway Roadway - other	0.26 Mile s	18000	20000	HSIP (Sectio n 148)	Urban Principal Arterial - Other	4069 0	50	State Highwa Y Agency	Minimizin g the conseque nces of leaving the road	Road Safety Audit
Shelby, 02807	Roadway Roadway - other	0.11 Mile s	98955	105780	HSIP (Sectio n 148)	Urban Minor Arterial	9160	35	City of Munici pal Highwa y Agency	Improving the design and operation of	Road Safety Audit

										highway intersecti ons	
Shelby, 02814	Roadway Roadway - other	0.2 Mile s	18000	20000	HSIP (Sectio n 148)	Urban Minor Arterial	1247 0	40	City of Munici pal Highwa y Agency	Improving the design and operation of highway intersecti ons	Road Safety Audit
Shelby, 02827	Roadway Roadway - other	0 Mile s	18000	20000	HSIP (Sectio n 148)	Urban Minor Arterial	1168 0	45	City of Munici pal Highwa y Agency	Improving the design and operation of highway intersecti ons	Road Safety Audit
Shelby, 02870	Roadway Roadway - other	1.15 Mile s	18000	20000	HSIP (Sectio n 148)	Urban Minor Arterial	5840	35	City of Munici pal Highwa y Agency	Minimizin g the conseque nces of leaving the road	Road Safety Audit

Shelby, 02875	Roadway Roadway - other	0 Mile s	18000	20000	HSIP (Sectio n 148)	Urban Minor Arterial	3404 0	45	City of Munici pal Highwa y Agency	Improving the design and operation of highway intersecti ons	Road Safety Audit
Shelby, 05135	Roadway Roadway - other	0.64 Mile s	37997	35552	HSIP (Sectio n 148)	Urban Minor Arterial	2464 0	45	City of Munici pal Highwa y Agency	Improving the design and operation of highway intersecti ons	Road Safety Audit
Shelby, SR- 57	Roadway Roadway - other	0.23 Mile s	18000	20000	HSIP (Sectio n 148)	Urban Principal Arterial - Other	3319 0	40	State Highwa y Agency	Minimizin g the conseque nces of leaving the road	Road Safety Audit
Shelby, 00801	Roadway Roadway - other	6.44 Mile s	499440	529600	HSIP (Sectio n 148)	Rural Minor Collector	350	45	County Highwa Y	Minimizin g the conseque	Road Safety Audit

									Agency	nces of leaving the road	
Shelby, I-40	Roadway Roadway - other	0.1 Mile s	18000	20000	HSIP (Sectio n 148)	Urban Principal Arterial - Interstat e	9898 0	55	State Highwa y Agency	Minimizin g the conseque nces of leaving the road	Road Safety Audit
Shelby, SR-3	Roadway Roadway - other	0.08 Mile s	241200	268000	HSIP (Sectio n 148)	Other	1157 0	35	State Highwa y Agency	Improving the design and operation of highway intersecti ons	Road Safety Audit
Shelby, SR-3	Roadway Roadway - other	0 Mile s	6831	7590	HSIP (Sectio n 148)	Urban Principal Arterial - Other	2150	35	State Highwa y Agency	Improving the design and operation of highway intersecti ons	Road Safety Audit

Shelby, SR- 385	Roadway Pavement surface - miscellaneous	1.85 Mile s	95500	95500	HSIP (Sectio n 148)	Urban Principal Arterial - Other Freeways and Expressw ays	2324 0	55	State Highwa Y Agency	Keeping vehicles in the roadway	Road Safety Audit
Shelby, SR- 57	Roadway Roadway - other	0 Mile s	18000	20000	HSIP (Sectio n 148)	Urban Principal Arterial - Other	4159 0	40	State Highwa y Agency	Improving the design and operation of highway intersecti ons	Road Safety Audit
Shelby, SR- 14	Roadway Pavement surface - miscellaneous	3.47 Mile s	211548	235053	HSIP (Sectio n 148)	Urban Principal Arterial - Other	3855 0	45	State Highwa Y Agency	Keeping vehicles in the roadway	Road Safety Audit
Shelby, SR- 175	Roadway Pavement surface - miscellaneous	1.51 Mile s	86596	86596	HSIP (Sectio n 148)	Urban Principal Arterial - Other	3687 0	45	State Highwa Y Agency	Keeping vehicles in the roadway	Road Safety Audit
Smith, SR-	Roadway Roadway -	0.4 Mile	180000	20000	HSIP (Sectio	Rural Major	680	40	State Highwa	Minimizin g the	Road Safety

141 Smith, SR-25	other Roadway Pavement	s 3.04	1007	1119	n 148) HSIP	Collector	7460	45	y Agency State	conseque nces of leaving the road Keeping	Audit Road Safety
	surface - miscellaneous	Mile s			(Sectio n 148)	Minor Arterial			Highwa Y Agency	vehicles in the roadway	Audit
Smith, SR-25	Roadway Roadway - other	0.12 Mile s	18000	20000	HSIP (Sectio n 148)	Rural Minor Arterial	7590	45	State Highwa y Agency	Minimizin g the conseque nces of leaving the road	Road Safety Audit
Smith, 264	Roadway Roadway - other	5.3 Mile s	18000	20000	HSIP (Sectio n 148)	Rural Major Collector	1920	45	State Highwa y Agency	Minimizin g the conseque nces of leaving the road	Road Safety Audit
Stewart, Various RT	Roadway Roadway - other	0 Mile s	4500	5000	HSIP (Sectio n 148)	Other	0	0	County Highwa y Agency	Minimizin g the conseque nces of leaving the road	Local Roads initiative Program

121

Stewart, SR- 49	Roadway Pavement surface - miscellaneous	4.94 Mile	106200	118000	HSIP (Sectio	Rural Minor	1470	55	State Highwa	Keeping vehicles	Road Safety Audit
		S			n 148)	Arterial			y Agency	in the roadway	
Sullivan, Various RT	Roadway Roadway - other	0 Mile s	218810	218810	HSIP (Sectio n 148)	Other	0	0	County Highwa y Agency	Minimizin g the conseque nces of leaving the road	Local Roads initiative Program
Sullivan, SR- 126	Roadway Roadway - other	8.25 Mile s	78986	87762	HSIP (Sectio n 148)	Urban Minor Arterial	7290	45	State Highwa Y Agency	Minimizin g the conseque nces of leaving the road	Road Safety Audit
Sullivan, SR- 390	Roadway Pavement surface - miscellaneous	2.31 Mile s	22000	22000	HSIP (Sectio n 148)	Other	4540	45	State Highwa Y Agency	Keeping vehicles in the roadway	Road Safety Audit
Sullivan, SR- 1	Intersection geometry Intersection geometrics - miscellaneous/other/u nspecified	0.19 Mile s	35640	39600	HSIP (Sectio n 148)	Rural Principal Arterial - Other	1692 0	55	State Highwa Y Agency	Improving the design and operation of highway	Road Safety Audit

Sullivan, SR- 1	Roadway Pavement surface - miscellaneous	3.14 Mile s	283000	283000	HSIP (Sectio n 148)	Urban Principal Arterial -	3898 0	50	State Highwa	intersecti ons Keeping vehicles in the	Road Safety Audit
		5			11 140)	Other			y Agency	roadway	
Sullivan, SR- 355	Roadway Pavement surface - miscellaneous	0.32 Mile s	30153	30153	HSIP (Sectio n 148)	Urban Minor Arterial	1086 0	40	State Highwa y Agency	Keeping vehicles in the roadway	Road Safety Audit
Sullivan, SR- 36	Roadway Pavement surface - miscellaneous	0.5 Mile s	22186	22186	HSIP (Sectio n 148)	Urban Principal Arterial - Other	8410	40	State Highwa Y Agency	Keeping vehicles in the roadway	Road Safety Audit
Sullivan, SR- 1	Roadway Pavement surface - miscellaneous	2.43 Mile s	5587	5587	HSIP (Sectio n 148)	Urban Principal Arterial - Other	2716 0	50	State Highwa Y Agency	Keeping vehicles in the roadway	Road Safety Audit
Sumner, SR- 25	Roadway Pavement surface - miscellaneous	1.84 Mile s	3654	4060	HSIP (Sectio n 148)	Urban Principal Arterial - Other	1173 0	50	State Highwa Y Agency	Keeping vehicles in the roadway	Road Safety Audit
Sumner, SR- 258	Roadway Roadway - other	0.16 Mile	101790 0	113100 0	HSIP (Sectio	Rural Minor	1228 0	40	State Highwa Y	Improving the design	Road Safety Audit

Sumner, SR-	Roadway Pavement	s 6.8	60125	60125	n 148) HSIP	Arterial	5040	55	Agency State	and operation of highway intersecti ons Keeping	Road Safety
52	surface - miscellaneous	Mile s		00125	(Sectio n 148)	Principal Arterial - Other		33	Highwa Y Agency	vehicles in the roadway	Audit
Sumner, SR- 386	Roadway Roadway - other	8.07 Mile s	18000	20000	HSIP (Sectio n 148)	Urban Principal Arterial - Other Freeways and Expressw ays	5187 0	65	State Highwa y Agency	Minimizin g the conseque nces of leaving the road	Road Safety Audit
Sumner, SR- 174	Roadway Pavement surface - miscellaneous	5.85 Mile s	50637	56264	HSIP (Sectio n 148)	Urban Minor Arterial	2334 0	40	State Highwa Y Agency	Keeping vehicles in the roadway	Road Safety Audit
Sumner, SR- 109	Roadway Pavement surface - miscellaneous	3.42 Mile s	930	930	HSIP (Sectio n 148)	Urban Principal Arterial - Other	9870	45	State Highwa Y Agency	Keeping vehicles in the roadway	Road Safety Audit

Sumner, SR-	Roadway Pavement	2.06	50732	50732	HSIP	Urban	2783	45	State	Keeping	Road Safety
6	surface - miscellaneous	Mile			(Sectio	Principal	0		Highwa	vehicles	Audit
		s			n 148)	Arterial -			у	in the	
						Other			Agency	roadway	
Tipton, SR-	Roadway Roadway -	0	62100	69000	HSIP	Rural	3730	55	State	Minimizin	Road Safety
384	other	Mile	02100	09000	(Sectio	Major	5750	55	Highwa	g the	Audit
304	other	-			(Sectio n 148)	Collector			Ū	U U	Auun
		S			11 148)	Collector			У Аларан	conseque	
									Agency	nces of	
										leaving	
										the road	
Tipton, SR-	Roadway Pavement	9.62	10109	10109	HSIP	Rural	1540	45	State	Keeping	Road Safety
178	surface - miscellaneous	Mile			(Sectio	Major			Highwa	vehicles	Audit
		s			n 148)	Collector			y	in the	
									Agency	roadway	
									.		
Tipton, SR-3	Roadway Pavement	3.3	17946	19940	HSIP	Urban	1169	55	State	Keeping	Road Safety
	surface - miscellaneous	Mile			(Sectio	Principal	0		Highwa	vehicles	Audit
		S			n 148)	Arterial -			У	in the	
						Other			Agency	roadway	
Trousdale,	Intersection geometry	3.41	133807	148675	HSIP	Rural	1580	45	State	Improving	Road Safety
SR-141	Intersection geometrics	Mile	95	50	(Sectio	Major			Highwa	the	Audit
	-	s			n 148)	Collector			у	design	
	miscellaneous/other/u								Agency	and	
	nspecified									operation	
										of	
										highway	
										intersecti	

										ons	
Trousdale, SR-141	Roadway Pavement surface - miscellaneous	4.26 Mile s	9000	9000	HSIP (Sectio n 148)	Rural Major Collector	5720	30	State Highwa Y Agency	Keeping vehicles in the roadway	Road Safety Audit
Trousdale, SR-260	Roadway Pavement surface - miscellaneous	5.62 Mile s	7002	7002	HSIP (Sectio n 148)	Rural Major Collector	700	40	State Highwa Y Agency	Keeping vehicles in the roadway	Road Safety Audit
Trousdale, Various RT	Roadway Roadway - other	0 Mile s	36000	40000	HSIP (Sectio n 148)	Other	0	0	County Highwa Y Agency	Minimizin g the conseque nces of leaving the road	Local Roads initiative Program
Unicoi, SR- 173	Roadway Pavement surface - miscellaneous	3.24 Mile s	32000	32000	HSIP (Sectio n 148)	Urban Minor Arterial	6070	35	State Highwa Y Agency	Keeping vehicles in the roadway	Road Safety Audit
Warren, SR- 127	Roadway Roadway - other	5.18 Mile s	291.42	291.42	HSIP (Sectio n 148)	Rural Major Collector	1160	45	State Highwa Y Agency	Minimizin g the conseque nces of leaving the road	Road Safety Audit

Warren, SR- 287	Roadway Roadway - other	13.3 Mile s	114007	114007	HSIP (Sectio n 148)	Rural Major Collector	400	55	State Highwa y Agency	Minimizin g the conseque nces of leaving the road	Road Safety Audit
Warren	Roadway Roadway - other	0 Mile s	18000	20000	HSIP (Sectio n 148)	Rural Local Road or Street	0	0	County Highwa y Agency	Minimizin g the conseque nces of leaving the road	Road Safety Audit
Warren	Roadway Roadway - other	0 Mile s	36000	40000	HSIP (Sectio n 148)	Rural Local Road or Street	0	0	County Highwa y Agency	Minimizin g the conseque nces of leaving the road	Local Roads initiative Program
Warren, SR- 55	Roadway Roadway - other	1.09 Mile s	17762	17762	HSIP (Sectio n 148)	Rural Principal Arterial - Other	8490	55	State Highwa Y Agency	Minimizin g the conseque nces of leaving the road	Road Safety Audit
Washington	Roadway Roadway - other	1.35 Mile	809100	899000	HSIP (Sectio	Rural Minor	2070	35	County Highwa Y	Minimizin g the conseque	Road Safety Audit

		S			n 148)	Collector			Agency	nces of leaving the road	
Washington, SR-354	Roadway Roadway - other	5.93 Mile s	152190	169100	HSIP (Sectio n 148)	Urban Minor Arterial	9510	30	State Highwa y Agency	Minimizin g the conseque nces of leaving the road	Road Safety Audit
Washington, SR-400	Roadway Roadway - other	0.4 Mile s	6402.4 6	7113.8 5	HSIP (Sectio n 148)	Urban Minor Arterial	3430	30	State Highwa Y Agency	Minimizin g the conseque nces of leaving the road	Road Safety Audit
Wayne, SR- 13	Roadway Roadway - other	4.89 Mile s	18000	20000	HSIP (Sectio n 148)	Rural Minor Arterial	290	55	State Highwa Y Agency	Minimizin g the conseque nces of leaving the road	Road Safety Audit
Wayne, SR- 203	Roadway Roadway - other	6.92 Mile s	20000	20000	HSIP (Sectio n 148)	Rural Major Collector	430	35	State Highwa Y Agency	Minimizin g the conseque nces of leaving	Road Safety Audit

										the road	
Wayne	Roadway Roadway - other	0 Mile s	45000	50000	HSIP (Sectio n 148)	Rural Local Road or Street	0	0	County Highwa Y Agency	Minimizin g the conseque nces of leaving the road	Local Roads initiative Program
Weakley, SR- 89	Roadway Roadway - other	4.88 Mile s	62481	63173	HSIP (Sectio n 148)	Rural Major Collector	580	50	State Highwa Y Agency	Minimizin g the conseque nces of leaving the road	Road Safety Audit
Weakley	Roadway Roadway - other	0 Mile s	36000	40000	HSIP (Sectio n 148)	Rural Local Road or Street	0	0	County Highwa Y Agency	Minimizin g the conseque nces of leaving the road	Local Roads initiative Program
Weakley, SR- 22	Roadway Roadway - other	10.3 Mile s	13312. 5	13312. 5	HSIP (Sectio n 148)	Rural Principal Arterial - Other	4790	65	State Highwa y Agency	Minimizin g the conseque nces of leaving the road	Road Safety Audit

Weakley, SR- 22	Roadway Roadway - other	4.74 Mile s	220404	220404	HSIP (Sectio n 148)	Rural Principal Arterial - Other	7840	55	State Highwa Y Agency	Minimizin g the conseque nces of leaving the road	Road Safety Audit
White, SR- 111	Roadway Roadway - other	2.71 Mile s	89100	99000	HSIP (Sectio n 148)	Rural Principal Arterial - Other	1357 0	55	State Highwa Y Agency	Minimizin g the conseque nces of leaving the road	Road Safety Audit
White, SR-26	Roadway Roadway - other	0.01 Mile s	22500	25000	HSIP (Sectio n 148)	Urban Principal Arterial - Other	1306 0	45	State Highwa y Agency	Minimizin g the conseque nces of leaving the road	Road Safety Audit
White, SR- 289	Roadway Roadway - other	2.68 Mile s	826.94	826.94	HSIP (Sectio n 148)	Rural Minor Arterial	5360	35	State Highwa y Agency	Minimizin g the conseque nces of leaving the road	Road Safety Audit
White, SR-1	Roadway Roadway - other	4.01 Mile	1624	1624	HSIP (Sectio	Rural Minor	3500	45	State Highwa Y	Minimizin g the conseque	Road Safety Audit

		S			n 148)	Arterial			Agency	nces of leaving the road	
Williamson, SR-106	Roadway Roadway - other	6.32 Mile s	82770	82770	HSIP (Sectio n 148)	Rural Major Collector	6200	55	State Highwa Y Agency	Minimizin g the conseque nces of leaving the road	Road Safety Audit
Williamson, I-65	Roadway Roadway - other	0 Mile s	4500	5000	HSIP (Sectio n 148)	Urban Principal Arterial - Interstat e	1459 80	70	State Highwa Y Agency	Minimizin g the conseque nces of leaving the road	Road Safety Audit
Williamson, SR-106	Roadway Roadway - other	6.65 Mile s	9793	10881	HSIP (Sectio n 148)	Urban Principal Arterial - Other	1611 0	40	State Highwa Y Agency	Minimizin g the conseque nces of leaving the road	Road Safety Audit
Williamson, SR-11	Roadway Roadway - other	9.72 Mile s	3828.0 8	4253.5 3	HSIP (Sectio n 148)	Urban Principal Arterial - Other	6190	55	State Highwa Y Agency	Minimizin g the conseque nces of leaving	Road Safety Audit

										the road	
Williamson, SR-253	Roadway Roadway - other	1.7 Mile s	100209	111343	HSIP (Sectio n 148)	Urban Minor Arterial	1858 0	45	State Highwa Y Agency	Minimizin g the conseque nces of leaving the road	Road Safety Audit
Williamson, SR-96	Roadway Roadway - other	5.26 Mile s	108105 .71	108105 .71	HSIP (Sectio n 148)	Rural Minor Arterial	6470	55	State Highwa Y Agency	Minimizin g the conseque nces of leaving the road	Road Safety Audit
Wilson, SR- 265	Roadway Roadway - other	4.33 Mile s	4873.1 5	4873.1 5	HSIP (Sectio n 148)	Rural Major Collector	1960	35	State Highwa Y Agency	Minimizin g the conseque nces of leaving the road	Road Safety Audit
Wilson, SR- 267	Roadway Roadway - other	10.7 4 Mile s	18000	18000	HSIP (Sectio n 148)	Rural Major Collector	460	40	State Highwa y Agency	Minimizin g the conseque nces of leaving the road	Road Safety Audit

Wilson, SR-	Roadway Roadway -	6.42	91800	102000	HSIP	Rural	9340	55	State	Minimizin	Road Safety
10	other	Mile s			(Sectio n 148)	Minor Arterial			Highwa y Agency	g the conseque nces of leaving the road	Audit
Wilson, SR- 171	Roadway Roadway - other	3.86 Mile s	111600	124000	HSIP (Sectio n 148)	Urban Minor Arterial	8790	45	State Highwa Y Agency	Minimizin g the conseque nces of leaving the road	Road Safety Audit
Wilson, SR- 26	Roadway Roadway - other	7.33 Mile s	7695.1 8	7695.1 8	HSIP (Sectio n 148)	Rural Minor Arterial	4660	45	State Highwa Y Agency	Minimizin g the conseque nces of leaving the road	Road Safety Audit
Anderson	Roadway Roadway - other	0 Mile s	130500	145000	HRRRP (SAFET EA-LU)	Rural Local Road or Street	0	0	County Highwa Y Agency	Minimizin g the conseque nces of leaving the road	Road Safety Audit
Anderson	Roadway Roadway - other	0 Mile	77820	79820	HRRRP (SAFET	Rural Local Road or	0	0	County Highwa Y	Minimizin g the conseque	Local Roads initiative

		S			EA-LU)	Street			Agency	nces of leaving the road	Program
Anderson, SR-116	Roadway Roadway - other	6.49 Mile s	18000	20000	HRRRP (SAFET EA-LU)	Rural Major Collector	470	45	State Highwa Y Agency	Minimizin g the conseque nces of leaving the road	Road Safety Audit
Anderson, SR-116	Roadway Roadway - other	1.74 Mile s	18000	20000	HRRRP (SAFET EA-LU)	Rural Major Collector	660	45	State Highwa Y Agency	Minimizin g the conseque nces of leaving the road	Road Safety Audit
Bedford	Roadway Roadway - other	5.16 Mile s	18000	20000	HRRRP (SAFET EA-LU)	Rural Minor Collector	650	45	County Highwa Y Agency	Minimizin g the conseque nces of leaving the road	Road Safety Audit
Bedford, SR- 269	Roadway Roadway - other	3.63 Mile s	18000	20000	HRRRP (SAFET EA-LU)	Rural Major Collector	1040	30	State Highwa Y Agency	Minimizin g the conseque nces of leaving	Road Safety Audit

										the road	
Benton, SR- 191	Roadway Roadway - other	3.28 Mile s	14658. 45	16287. 16	HRRRP (SAFET EA-LU)	Rural Major Collector	1000	40	State Highwa y Agency	Minimizin g the conseque nces of leaving the road	Road Safety Audit
Benton, SR- 69A	Roadway Roadway - other	6.27 Mile s	18000	20000	HRRRP (SAFET EA-LU)	Rural Principal Arterial - Other	4080	55	State Highwa Y Agency	Minimizin g the conseque nces of leaving the road	Road Safety Audit
Bradley	Roadway Roadway - other	0 Mile s	11700	13000	HRRRP (SAFET EA-LU)	Rural Local Road or Street	0	0	County Highwa Y Agency	Minimizin g the conseque nces of leaving the road	Local Roads initiative Program
Bradley, SR- 313	Roadway Roadway - other	0 Mile s	18000	20000	HRRRP (SAFET EA-LU)	Rural Major Collector	2640	45	State Highwa y Agency	Minimizin g the conseque nces of leaving the road	Road Safety Audit

Bradley ,SR- 74	Roadway Roadway - other	9.11 Mile s	18000	20000	HRRRP (SAFET EA-LU)	Rural Major Collector	1810	55	State Highwa y Agency	Minimizin g the conseque nces of leaving the road	Road Safety Audit
Campbell, SR-297	Roadway Roadway - other	0 Mile s	18000	20000	HRRRP (SAFET EA-LU)	Rural Major Collector	940	45	State Highwa Y Agency	Minimizin g the conseque nces of leaving the road	Road Safety Audit
Campbell, SR-297	Roadway Roadway - other	0 Mile s	18000	20000	HRRRP (SAFET EA-LU)	Rural Major Collector	940	45	State Highwa Y Agency	Minimizin g the conseque nces of leaving the road	Road Safety Audit
Carter	Roadway Roadway - other	0 Mile s	9900	11000	HRRRP (SAFET EA-LU)	Rural Local Road or Street	0	0	County Highwa y Agency	Minimizin g the conseque nces of leaving the road	Local Roads initiative Program
Cheatham	Roadway Roadway - other	0 Mile	4500	5000	HRRRP (SAFET	Rural Local Road or	0	0	County Highwa Y	Minimizin g the conseque	Local Roads initiative

		S			EA-LU)	Street			Agency	nces of leaving the road	Program
Claiborne	Roadway Roadway - other	0 Mile s	18000	20000	HRRRP (SAFET EA-LU)	Rural Local Road or Street	0	0	County Highwa Y Agency	Minimizin g the conseque nces of leaving the road	Road Safety Audit
Claiborne	Roadway Roadway - other	0 Mile s	18000	20000	HRRRP (SAFET EA-LU)	Rural Local Road or Street	0	0	County Highwa Y Agency	Minimizin g the conseque nces of leaving the road	Road Safety Audit
Claiborne, SR-90	Roadway Roadway - other	4.36 Mile s	18000	20000	HRRRP (SAFET EA-LU)	Rural Major Collector	1610	40	State Highwa Y Agency	Minimizin g the conseque nces of leaving the road	Road Safety Audit
Cocke	Roadway Roadway - other	11.4 6 Mile s	21600	24000	HRRRP (SAFET EA-LU)	Other	570	30	County Highwa Y Agency	Minimizin g the conseque nces of leaving	Road Safety Audit

										the road	
Coffee	Roadway Roadway - other	6.56 Mile s	4500	5000	HRRRP (SAFET EA-LU)	Urban Local Road or Street	0	30	County Highwa Y Agency	Minimizin g the conseque nces of leaving the road	Road Safety Audit
Coffee, SR- 280	Roadway Roadway - other	4.71 Mile s	4500	5000	HRRRP (SAFET EA-LU)	Rural Major Collector	1080	45	State Highwa Y Agency	Minimizin g the conseque nces of leaving the road	Road Safety Audit
Coffee	Roadway Roadway - other	4.31 Mile s	40672	48072	HRRRP (SAFET EA-LU)	Rural Minor Collector	690	45	County Highwa Y Agency	Minimizin g the conseque nces of leaving the road	Road Safety Audit
Coffee	Roadway Roadway - other	0 Mile s	4500	5000	HRRRP (SAFET EA-LU)	Rural Local Road or Street	0	0	County Highwa y Agency	Minimizin g the conseque nces of leaving the road	Local Roads initiative Program

Cumberland	Roadway Roadway - other	2.78 Mile s	4500	5000	HRRRP (SAFET EA-LU)	Rural Minor Collector	640	30	County Highwa Y Agency	Minimizin g the conseque nces of leaving the road	Road Safety Audit
Cumberland, SR-101	Roadway Roadway - other	5.75 Mile s	113851	115551	HRRRP (SAFET EA-LU)	Rural Major Collector	1520	55	State Highwa y Agency	Minimizin g the conseque nces of leaving the road	Road Safety Audit
Cumberland	Roadway Roadway - other	3.46 Mile s	85682	86702	HRRRP (SAFET EA-LU)	Rural Minor Collector	690	45	County Highwa Y Agency	Minimizin g the conseque nces of leaving the road	Road Safety Audit
Cumberland	Roadway Roadway - other	0.12 Mile s	29950	30500	HRRRP (SAFET EA-LU)	Rural Minor Collector	690	45	County Highwa Y Agency	Minimizin g the conseque nces of leaving the road	Road Safety Audit
Cumberland, SR-24	Roadway Roadway - other	1.1 Mile	43500	45000	HRRRP (SAFET	Rural Major	3910	55	State Highwa Y	Minimizin g the conseque	Road Safety Audit

		S			EA-LU)	Collector			Agency	nces of leaving the road	
Cumberland, SR-24	Roadway Roadway - other	0 Mile s	14600	15000	HRRRP (SAFET EA-LU)	Rural Major Collector	3910	55	State Highwa Y Agency	Minimizin g the conseque nces of leaving the road	Road Safety Audit
Davidson, SR-251	Roadway Roadway - other	7.47 Mile s	64579. 6	71755. 11	HRRRP (SAFET EA-LU)	Rural Major Collector	3410	50	State Highwa Y Agency	Minimizin g the conseque nces of leaving the road	Road Safety Audit
Dickson, SR- 48	Roadway Roadway - other	3.53 Mile s	15480	17200	HRRRP (SAFET EA-LU)	Rural Major Collector	4900	45	State Highwa Y Agency	Minimizin g the conseque nces of leaving the road	Road Safety Audit
Dyer	Roadway Roadway - other	0 Mile s	27569	30632	HRRRP (SAFET EA-LU)	Rural Local Road or Street	0	0	County Highwa Y Agency	Minimizin g the conseque nces of leaving	Local Roads initiative Program

										the road	
Dyer	Roadway Roadway - other	0 Mile s	18000	20000	HRRRP (SAFET EA-LU)	Rural Local Road or Street	0	0	County Highwa Y Agency	Minimizin g the conseque nces of leaving the road	Road Safety Audit
Dyer, SR-77	Roadway Roadway - other	0.04 Mile s	62404	69337	HRRRP (SAFET EA-LU)	Rural Major Collector	5090	55	State Highwa Y Agency	Minimizin g the conseque nces of leaving the road	Road Safety Audit
Fayette, SR- 194	Roadway Roadway - other	5.98 Mile s	14609	14609	HRRRP (SAFET EA-LU)	Rural Major Collector	1110	40	State Highwa Y Agency	Minimizin g the conseque nces of leaving the road	Road Safety Audit
Fayette, SR- 196	Roadway Roadway - other	0.63 Mile s	72785	80872	HRRRP (SAFET EA-LU)	Rural Major Collector	4890	35	State Highwa y Agency	Minimizin g the conseque nces of leaving the road	Road Safety Audit

Gibson, SR-	Roadway Roadway -	3.43	18000	20000	HRRRP	Rural	2210	55	State	Minimizin	Road Safety
152	other	Mile s			(SAFET EA-LU)	Major Collector			Highwa y Agency	g the conseque nces of leaving the road	Audit
Giles	Roadway Roadway - other	3.72 Mile s	6307.1 5	6307.1 5	HRRRP (SAFET EA-LU)	Rural Minor Collector	750	40	County Highwa Y Agency	Minimizin g the conseque nces of leaving the road	Road Safety Audit
Giles	Roadway Roadway - other	1.5 Mile s	986.81	986.81	HRRRP (SAFET EA-LU)	Rural Minor Collector	630	30	County Highwa Y Agency	Minimizin g the conseque nces of leaving the road	Road Safety Audit
Grainger	Roadway Roadway - other	3.13 Mile s	4500	5000	HRRRP (SAFET EA-LU)	Rural Minor Collector	0	0	County Highwa Y Agency	Minimizin g the conseque nces of leaving the road	Road Safety Audit
Grainger, SR- 131	Roadway Roadway - other	3.76 Mile	69300	77000	HRRRP (SAFET	Rural Major	1200	55	State Highwa Y	Minimizin g the conseque	Road Safety Audit

		S			EA-LU)	Collector			Agency	nces of leaving the road	
Grainger, SR- 375	Roadway Roadway - other	3.77 Mile s	4400	4400	HRRRP (SAFET EA-LU)	Rural Major Collector	2030	45	State Highwa Y Agency	Minimizin g the conseque nces of leaving the road	Road Safety Audit
Greene	Roadway Roadway - other	4.05 Mile s	3404.6 1	3404.6 1	HRRRP (SAFET EA-LU)	Rural Minor Collector	3730	40	County Highwa Y Agency	Minimizin g the conseque nces of leaving the road	Road Safety Audit
Greene	Roadway Roadway - other	10.5 Mile s	4855.9 9	4855.9 9	HRRRP (SAFET EA-LU)	Rural Local Road or Street	680	45	County Highwa y Agency	Minimizin g the conseque nces of leaving the road	Road Safety Audit
Greene	Roadway Roadway - other	26.2 6 Mile s	4500	5000	HRRRP (SAFET EA-LU)	Rural Local Road or Street	0	0	County Highwa y Agency	Minimizin g the conseque nces of leaving	Local Roads initiative Program

										the road	
Hamblen, SR-113	Roadway Roadway - other	2.93 Mile s	100000	103500	HRRRP (SAFET EA-LU)	Rural Major Collector	1450	45	State Highwa Y Agency	Minimizin g the conseque nces of leaving the road	Road Safety Audit
Hardin, SR- 203	Roadway Roadway - other	0 Mile s	18000	20000	HRRRP (SAFET EA-LU)	Rural Major Collector	430	45	State Highwa Y Agency	Minimizin g the conseque nces of leaving the road	Road Safety Audit
Hardin, SR- 203	Roadway Roadway - other	9.02 Mile s	18000	20000	HRRRP (SAFET EA-LU)	Rural Major Collector	430	45	State Highwa Y Agency	Minimizin g the conseque nces of leaving the road	Road Safety Audit
Hawkins, SR- 113	Roadway Roadway - other	4.14 Mile s	30960	31260	HRRRP (SAFET EA-LU)	Rural Major Collector	2770	45	State Highwa y Agency	Minimizin g the conseque nces of leaving the road	Road Safety Audit

Hawkins	Roadway Roadway - other	6.81 Mile s	58000	58000	HRRRP (SAFET EA-LU)	Rural Minor Collector	670	30	County Highwa Y Agency	Minimizin g the conseque nces of leaving the road	Road Safety Audit
Hawkins, SR- 344	Roadway Roadway - other	4.81 Mile s	76000	78000	HRRRP (SAFET EA-LU)	Rural Major Collector	1660	40	State Highwa y Agency	Minimizin g the conseque nces of leaving the road	Road Safety Audit
Hawkins	Roadway Roadway - other	0 Mile s	4500	5000	HRRRP (SAFET EA-LU)	Rural Local Road or Street	0	0	County Highwa Y Agency	Minimizin g the conseque nces of leaving the road	Local Roads initiative Program
Henderson, SR-104	Roadway Roadway - other	0.1 Mile s	49989. 85	55544. 28	HRRRP (SAFET EA-LU)	Rural Major Collector	500	55	State Highwa Y Agency	Minimizin g the conseque nces of leaving the road	Road Safety Audit
Henderson, SR-114	Roadway Roadway - other	4.16 Mile	18000	20000	HRRRP (SAFET	Rural Major	1460	30	State Highwa Y	Minimizin g the conseque	Road Safety Audit

		S			EA-LU)	Collector			Agency	nces of leaving the road	
Hickman, SR- 48	Roadway Roadway - other	3.57 Mile s	18461. 68	18461. 68	HRRRP (SAFET EA-LU)	Rural Major Collector	1480	50	State Highwa Y Agency	Minimizin g the conseque nces of leaving the road	Road Safety Audit
Jefferson	Roadway Roadway - other	5.35 Mile s	10000	10000	HRRRP (SAFET EA-LU)	Rural Minor Collector	710	45	County Highwa Y Agency	Minimizin g the conseque nces of leaving the road	Road Safety Audit
Jefferson	Roadway Roadway - other	2.5 Mile s	16258. 74	16258. 74	HRRRP (SAFET EA-LU)	Rural Minor Collector	400	35	County Highwa Y Agency	Minimizin g the conseque nces of leaving the road	Road Safety Audit
Lauderdale, SR-209	Roadway Roadway - other	0 Mile s	18000	20000	HRRRP (SAFET EA-LU)	Rural Major Collector	2030	30	State Highwa Y Agency	Minimizin g the conseque nces of leaving	Road Safety Audit

										the road	
Lauderdale	Roadway Roadway - other	0 Mile s	3937	4375	HRRRP (SAFET EA-LU)	Rural Local Road or Street	0	0	County Highwa y Agency	Minimizin g the conseque nces of leaving the road	Local Roads initiative Program
Lawrence, SR-242	Roadway Roadway - other	12.9 5 Mile s	10566. 79	10566. 79	HRRRP (SAFET EA-LU)	Rural Major Collector	770	45	State Highwa Y Agency	Minimizin g the conseque nces of leaving the road	Road Safety Audit
Lawrence	Roadway Roadway - other	4.97 Mile s	2638.1 1	2638.1 1	HRRRP (SAFET EA-LU)	Rural Minor Collector	1180	45	County Highwa Y Agency	Minimizin g the conseque nces of leaving the road	Road Safety Audit
Lincoln, SR- 110	Roadway Roadway - other	1.95 Mile s	18000	20000	HRRRP (SAFET EA-LU)	Urban Minor Arterial	4500	45	State Highwa Y Agency	Minimizin g the conseque nces of leaving the road	Road Safety Audit

Lincoln, SR- 121	Roadway Roadway - other	4.35 Mile s	18000	20000	HRRRP (SAFET EA-LU)	Rural Major Collector	1040	55	State Highwa Y Agency	Minimizin g the conseque nces of leaving	Road Safety Audit
Lincoln, SR- 275	Roadway Roadway - other	7.03 Mile s	18900	21000	HRRRP (SAFET EA-LU)	Rural Major Collector	610	55	State Highwa y Agency	the road Minimizin g the conseque nces of leaving the road	Road Safety Audit
Lincoln, SR- 110	Roadway Roadway - other	8.61 Mile s	10419. 03	10419. 03	HRRRP (SAFET EA-LU)	Urban Minor Arterial	4500	45	State Highwa y Agency	Minimizin g the conseque nces of leaving the road	Road Safety Audit
Lincoln, SR- 274	Roadway Roadway - other	11.1 2 Mile s	66.42	66.42	HRRRP (SAFET EA-LU)	Rural Major Collector	520	50	County Highwa y Agency	Minimizin g the conseque nces of leaving the road	Road Safety Audit
Macon, SR- 10	Roadway Roadway - other	2.86 Mile	18000	20000	HRRRP (SAFET	Rural Major	5580	55	State Highwa Y	Minimizin g the conseque	Road Safety Audit

		S			EA-LU)	Collector			Agency	nces of leaving the road	
Madison, SR- 1	Roadway Roadway - other	7.3 Mile s	2818.4 9	3131.6 6	HRRRP (SAFET EA-LU)	Rural Major Collector	3100	55	State Highwa Y Agency	Minimizin g the conseque nces of leaving the road	Road Safety Audit
Madison, SR- 186	Roadway Roadway - other	1.7 Mile s	3647.2 8	4052.1 9	HRRRP (SAFET EA-LU)	Rural Major Collector	740	55	State Highwa Y Agency	Minimizin g the conseque nces of leaving the road	Road Safety Audit
Marion, SR-2	Roadway Roadway - other	6.21 Mile s	4500	5000	HRRRP (SAFET EA-LU)	Rural Major Collector	570	55	State Highwa Y Agency	Minimizin g the conseque nces of leaving the road	Road Safety Audit
Marshall, SR- 272	Roadway Roadway - other	4.99 Mile s	18000	20000	HRRRP (SAFET EA-LU)	Rural Major Collector	1500	55	State Highwa Y Agency	Minimizin g the conseque nces of leaving	Road Safety Audit

										the road	
Marshall, SR- 99	Roadway Roadway - other	5.78 Mile s	18000	20000	HRRRP (SAFET EA-LU)	Rural Major Collector	1160	55	State Highwa Y Agency	Minimizin g the conseque nces of leaving the road	Road Safety Audit
Maury	Roadway Roadway - other	4.49 Mile s	87000	87000	HRRRP (SAFET EA-LU)	Rural Minor Collector	1110	45	County Highwa Y Agency	Minimizin g the conseque nces of leaving the road	Road Safety Audit
Maury	Roadway Roadway - other	5.98 Mile s	19597. 43	19597. 43	HRRRP (SAFET EA-LU)	Rural Minor Collector	1020	45	County Highwa Y Agency	Minimizin g the conseque nces of leaving the road	Road Safety Audit
McMinn	Roadway Roadway - other	0 Mile s	13500	15000	HRRRP (SAFET EA-LU)	Rural Local Road or Street	0	0	County Highwa y Agency	Minimizin g the conseque nces of leaving the road	Local Roads initiative Program

McMinn, SR- 163	Roadway Roadway - other	0.1 Mile s	7500	7500	HRRRP (SAFET EA-LU)	Rural Major Collector	2890	55	State Highwa Y Agency	Minimizin g the conseque nces of leaving the road	Road Safety Audit
McMinn	Roadway Roadway - other	0 Mile s	18000	20000	HRRRP (SAFET EA-LU)	Rural Local Road or Street	0	0	County Highwa y Agency	Minimizin g the conseque nces of leaving the road	Road Safety Audit
Meigs	Roadway Roadway - other	0 Mile s	36000	40000	HRRRP (SAFET EA-LU)	Rural Local Road or Street	0	0	County Highwa y Agency	Minimizin g the conseque nces of leaving the road	Local Roads initiative Program
Monroe	Roadway Roadway - other	0 Mile s	43200	48000	HRRRP (SAFET EA-LU)	Rural Local Road or Street	0	0	County Highwa y Agency	Minimizin g the conseque nces of leaving the road	Road Safety Audit
Monroe	Roadway Roadway - other	0 Mile	36000	40000	HRRRP (SAFET	Rural Local Road or	0	0	County Highwa Y	Minimizin g the conseque	Local Roads initiative

		S			EA-LU)	Street			Agency	nces of leaving the road	Program
Obion, SR-21	Roadway Roadway - other	4.87 Mile s	18000	20000	HRRRP (SAFET EA-LU)	Rural Major Collector	1190	50	State Highwa Y Agency	Minimizin g the conseque nces of leaving the road	Road Safety Audit
Perry	Roadway Roadway - other	5.22 Mile s	10722. 55	10722. 55	HRRRP (SAFET EA-LU)	Rural Local Road or Street	0	0	County Highwa Y Agency	Minimizin g the conseque nces of leaving the road	Road Safety Audit
Polk	Roadway Roadway - other	4.19 Mile s	18000	20000	HRRRP (SAFET EA-LU)	Rural Minor Collector	1200	35	County Highwa Y Agency	Minimizin g the conseque nces of leaving the road	Road Safety Audit
Polk, SR-30	Roadway Roadway - other	9.04 Mile s	18000	20000	HRRRP (SAFET EA-LU)	Rural Major Collector	280	55	State Highwa Y Agency	Minimizin g the conseque nces of leaving	Road Safety Audit

										the road	
Polk	Roadway Roadway - other	0 Mile s	36000	40000	HRRRP (SAFET EA-LU)	Rural Local Road or Street	0	0	County Highwa y Agency	Minimizin g the conseque nces of leaving the road	Local Roads initiative Program
Putnam	Roadway Roadway - other	0 Mile s	18000	20000	HRRRP (SAFET EA-LU)	Rural Local Road or Street	0	0	County Highwa Y Agency	Minimizin g the conseque nces of leaving the road	Road Safety Audit
Putnam, SR- 135	Roadway Roadway - other	0 Mile s	16868	18741	HRRRP (SAFET EA-LU)	Rural Major Collector	4620	55	State Highwa Y Agency	Minimizin g the conseque nces of leaving the road	Road Safety Audit
Putnam, SR- 141	Roadway Roadway - other	1.04 Mile s	13300	13000	HRRRP (SAFET EA-LU)	Rural Major Collector	580	45	State Highwa Y Agency	Minimizin g the conseque nces of leaving the road	Road Safety Audit

Putnam	Roadway Roadway - other	0.94 Mile s	18000	18000	HRRRP (SAFET EA-LU)	Rural Minor Collector	610	45	County Highwa y Agency	Minimizin g the conseque nces of leaving the road	Road Safety Audit
Putnam	Roadway Roadway - other	0 Mile s	18000	20000	HRRRP (SAFET EA-LU)	Rural Local Road or Street	0	0	County Highwa Y Agency	Minimizin g the conseque nces of leaving the road	Road Safety Audit
Putnam	Roadway Roadway - other	0 Mile s	261139	262139	HRRRP (SAFET EA-LU)	Rural Local Road or Street	0	0	County Highwa y Agency	Minimizin g the conseque nces of leaving the road	Local Roads initiative Program
Roane, SR-1	Roadway Roadway - other	3.79 Mile s	4500	5000	HRRRP (SAFET EA-LU)	Rural Major Collector	4190	55	State Highwa Y Agency	Minimizin g the conseque nces of leaving the road	Road Safety Audit
Roane, SR-1	Roadway Roadway - other	0 Mile	18000	20000	HRRRP (SAFET	Rural Major	4190	55	State Highwa Y	Minimizin g the conseque	Road Safety Audit

		S			EA-LU)	Collector			Agency	nces of leaving the road	
Roane	Roadway Roadway - other	0 Mile s	36000	40000	HRRRP (SAFET EA-LU)	Rural Local Road or Street	0	0	County Highwa y Agency	Minimizin g the conseque nces of leaving the road	Local Roads initiative Program
Robertson	Roadway Roadway - other	0 Mile s	204066	205146	HRRRP (SAFET EA-LU)	Rural Local Road or Street	0	0	County Highwa Y Agency	Minimizin g the conseque nces of leaving the road	Local Roads initiative Program
Rutherford, SR-99	Roadway Roadway - other	9.95 Mile s	4500	5000	HRRRP (SAFET EA-LU)	Rural Major Collector	570	50	State Highwa Y Agency	Minimizin g the conseque nces of leaving the road	Road Safety Audit
Rutherford, SR-266	Roadway Roadway - other	0 Mile s	4500	5000	HRRRP (SAFET EA-LU)	Rural Major Collector	1690	55	State Highwa Y Agency	Minimizin g the conseque nces of leaving	Road Safety Audit

										the road	
Rutherford	Roadway Roadway - other	0 Mile s	18000	20000	HRRRP (SAFET EA-LU)	Rural Local Road or Street	0	0	County Highwa Y Agency	Minimizin g the conseque nces of leaving the road	Road Safety Audit
Rutherford, SR-99	Roadway Roadway - other	0 Mile s	18000	8564.0 6	HRRRP (SAFET EA-LU)	Rural Major Collector	2110	45	State Highwa Y Agency	Minimizin g the conseque nces of leaving the road	Road Safety Audit
Sevier	Roadway Roadway - other	0.1 Mile s	64029	71143	HRRRP (SAFET EA-LU)	Rural Minor Collector	2380	30	County Highwa Y Agency	Minimizin g the conseque nces of leaving the road	Road Safety Audit
Sevier	Roadway Roadway - other	3.2 Mile s	12869	12600	HRRRP (SAFET EA-LU)	Rural Minor Collector	4970	25	County Highwa y Agency	Minimizin g the conseque nces of leaving the road	Road Safety Audit

2013 Tennessee Highway Safety Improvement Program

Sevier	Roadway Roadway - other	0 Mile s	4500	5000	HRRRP (SAFET EA-LU)	Rural Local Road or Street	0	0	County Highwa y Agency	Minimizin g the conseque nces of leaving the road	Local Roads initiative Program
Stewart, SR- 232	Roadway Roadway - other	6.98 Mile s	6670.0 6	6670.0 6	HRRRP (SAFET EA-LU)	Rural Major Collector	250	35	State Highwa Y Agency	Minimizin g the conseque nces of leaving the road	Road Safety Audit
Stewart, SR- 232	Roadway Roadway - other	4.27 Mile s	1229.8 2	1229.8 2	HRRRP (SAFET EA-LU)	Rural Major Collector	800	35	State Highwa Y Agency	Minimizin g the conseque nces of leaving the road	Road Safety Audit
Sullivan	Roadway Roadway - other	0 Mile s	8550	9500	HRRRP (SAFET EA-LU)	Rural Local Road or Street	0	0	County Highwa Y Agency	Minimizin g the conseque nces of leaving the road	Local Roads initiative Program
Sullivan	Roadway Roadway - other	0 Mile	18000	20000	HRRRP (SAFET	Rural Local Road or	0	0	County Highwa Y	Minimizin g the conseque	Road Safety Audit

		S			EA-LU)	Street			Agency	nces of leaving the road	
Tipton, SR- 59	Roadway Roadway - other	8.66 Mile s	18916	21017	HRRRP (SAFET EA-LU)	Rural Major Collector	740	55	State Highwa Y Agency	Minimizin g the conseque nces of leaving the road	Road Safety Audit
Tipton	Roadway Roadway - other	0 Mile s	8935.4 1	8882.2 6	HRRRP (SAFET EA-LU)	Rural Local Road or Street	0	0	County Highwa Y Agency	Minimizin g the conseque nces of leaving the road	Local Roads initiative Program
Washington	Roadway Roadway - other	8.51 Mile s	18000	20000	HRRRP (SAFET EA-LU)	Rural Minor Collector	840	40	County Highwa Y Agency	Minimizin g the conseque nces of leaving the road	Road Safety Audit
Washington	Roadway Roadway - other	0 Mile s	199000	199000	HRRRP (SAFET EA-LU)	Rural Local Road or Street	0	0	County Highwa y Agency	Minimizin g the conseque nces of leaving	Local Roads initiative Program

										the road	
Williamson, SR-252	Roadway Roadway - other	0.1 Mile s	3073.8 2	3415.3 6	HRRRP (SAFET EA-LU)	Rural Major Collector	1520	40	State Highwa Y Agency	Minimizin g the conseque nces of leaving the road	Road Safety Audit
Wilson	Roadway Roadway - other	0 Mile s	18000	20000	HRRRP (SAFET EA-LU)	Rural Local Road or Street	0	0	County Highwa Y Agency	Minimizin g the conseque nces of leaving the road	Road Safety Audit
Wilson, SR- 141	Roadway Roadway - other	3.45 Mile s	56350	56500	HRRRP (SAFET EA-LU)	Rural Major Collector	5610	45	State Highwa Y Agency	Minimizin g the conseque nces of leaving the road	Road Safety Audit
Wilson, SR- 141	Roadway Roadway - other	2.49 Mile s	18000	20000	HRRRP (SAFET EA-LU)	Rural Major Collector	1580	45	State Highwa y Agency	Minimizin g the conseque nces of leaving the road	Road Safety Audit

2013 Te	nnessee	Highway Safety	Improvement Program
---------	---------	-----------------------	---------------------

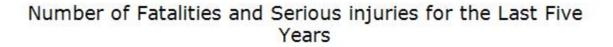
Progress in Achieving Safety Performance Targets

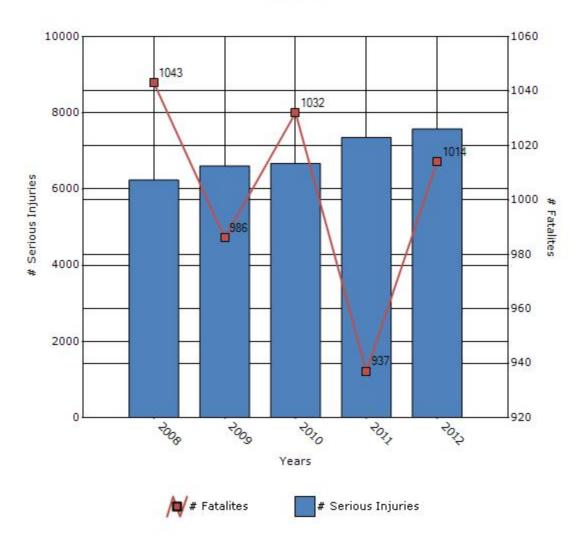
Overview of General Safety Trends

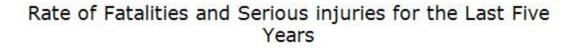
Present data showing the general highway safety trends in the state for the past five years.

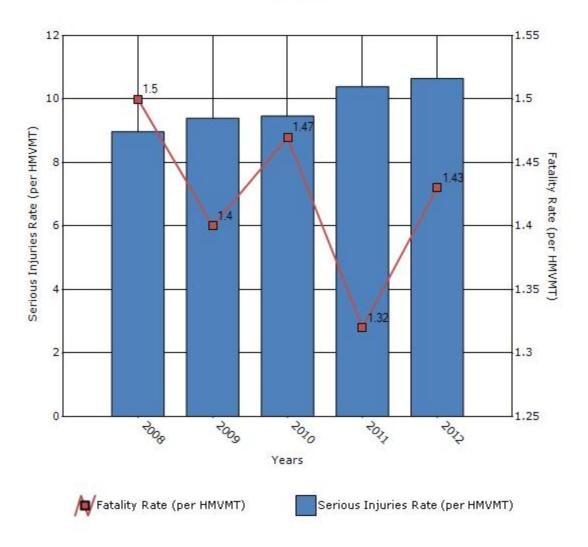
Performance Measures*	2008	2009	2010	2011	2012
Number of fatalities	1043	986	1032	937	1014
Number of serious injuries	6234	6604	6673	7353	7574
Fatality rate (per HMVMT)	1.5	1.4	1.47	1.32	1.43
Serious injury rate (per HMVMT)	8.97	9.4	9.47	10.39	10.65

*Performance measure data is presented using a five-year rolling average.









To the maximum extent possible, present performance measure* data by functional classification and ownership.

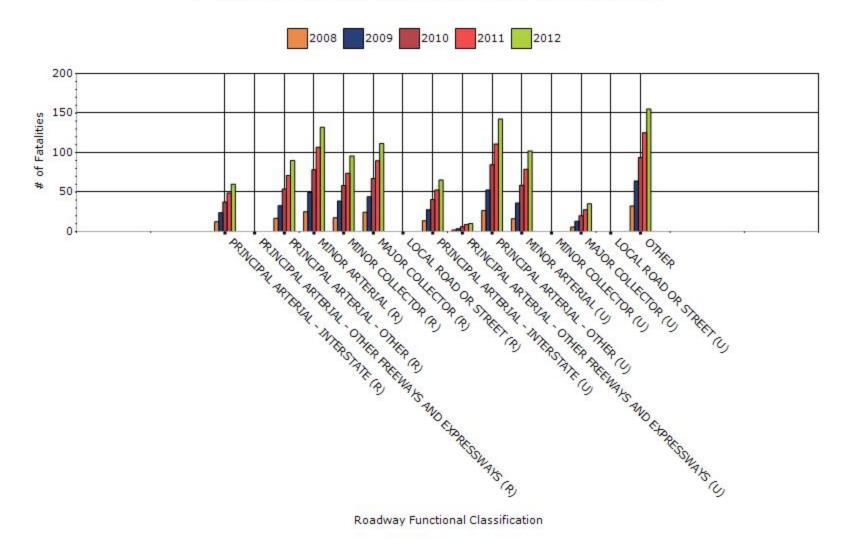
Year - 2012

Function Classification	Number of fatalities	Number of serious injuries	Fatality rate (per HMVMT)	Serious injury rate (per HMVMT)
RURAL PRINCIPAL ARTERIAL - INTERSTATE	60	275.8	0.826	3.168
RURAL PRINCIPAL ARTERIAL - OTHER FREEWAYS AND EXPRESSWAYS	0	0	0	0
RURAL PRINCIPAL ARTERIAL - OTHER	90	408.4	1.658	7.52
RURAL MINOR ARTERIAL	132	665.4	2.634	13.272
RURAL MINOR COLLECTOR	95.6	531.2	3.474	19.322
RURAL MAJOR COLLECTOR	111.6	558.8	3.48	17.428
RURAL LOCAL ROAD OR STREET	0	0	0	0
URBAN PRINCIPAL	65.2	316	0.558	2.706

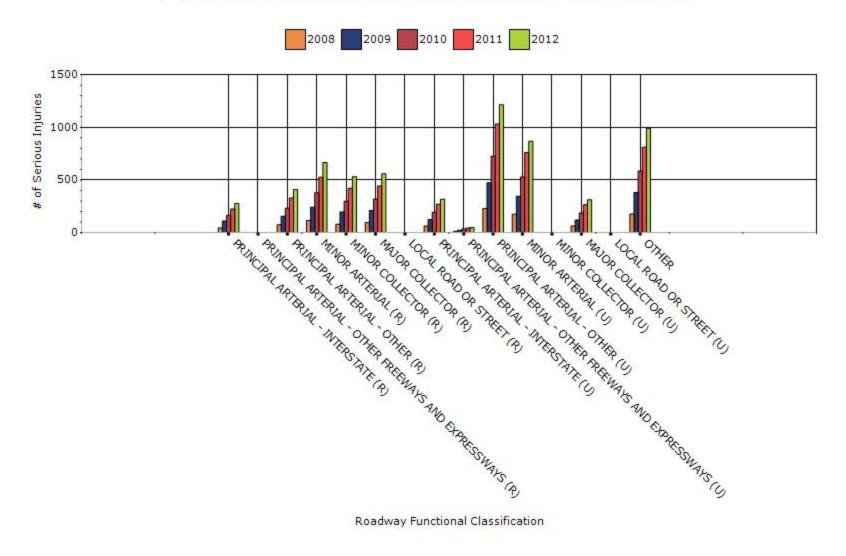
2013 Tennessee Highway Safety Improvement Program

ARTERIAL - INTERSTATE				
URBAN PRINCIPAL ARTERIAL - OTHER FREEWAYS AND EXPRESSWAYS	10.2	49	0.512	2.458
URBAN PRINCIPAL ARTERIAL - OTHER	142.6	1213.6	1.32	11.222
URBAN MINOR ARTERIAL	102	867.4	1.236	10.56
URBAN MINOR COLLECTOR	0	0	0	0
URBAN MAJOR COLLECTOR	35.2	311.4	1.186	10.496
URBAN LOCAL ROAD OR STREET	0	0	0	0
OTHER	155.2	990	0	0
OTHER	155.2	990	0	0

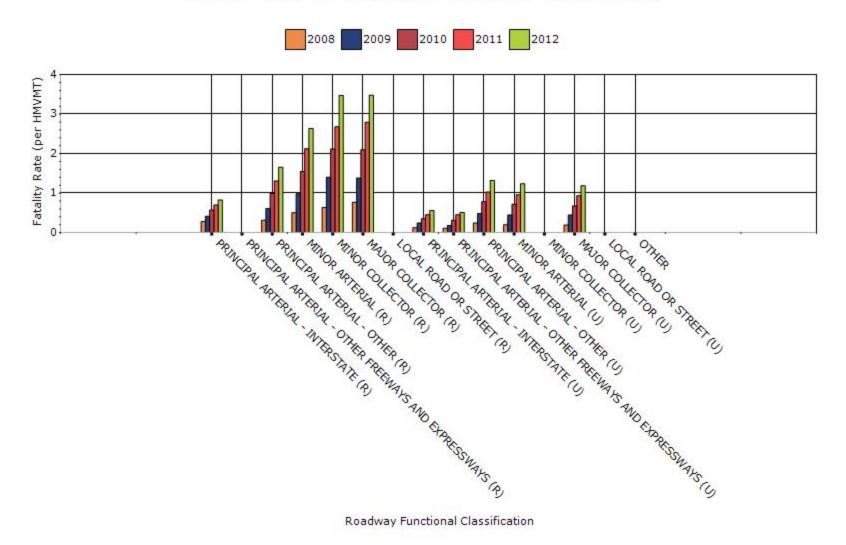
Fatalities by Roadway Functional Classification



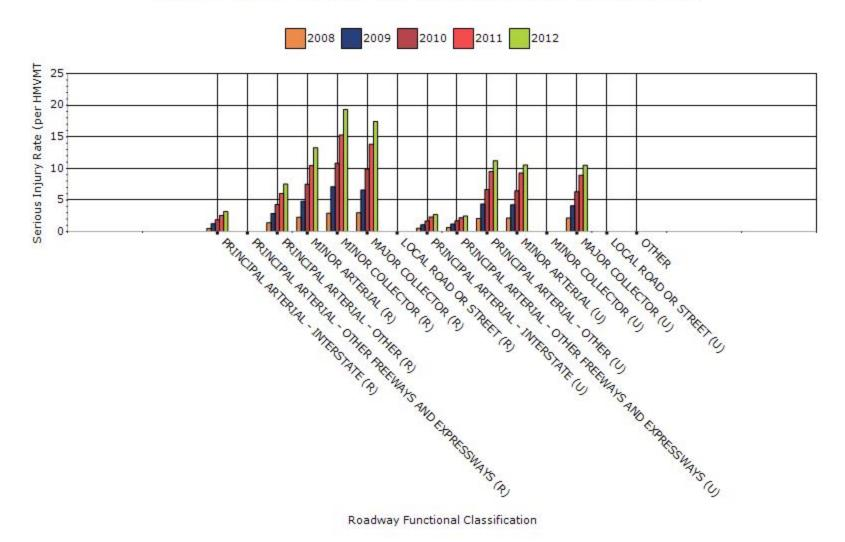
Serious Injuries by Roadway Functional Classification



Fatality Rate by Roadway Functional Classification



Serious Injury Rate by Roadway Functional Classification



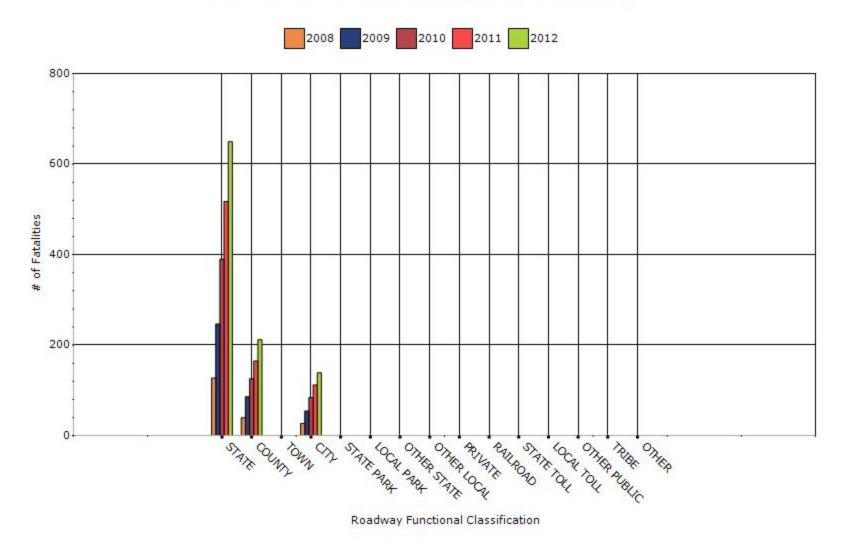
Year - 2012

Roadway Ownership	Number of fatalities	Number of serious injuries	Fatality rate (per HMVMT)	Serious injury rate (per HMVMT)
STATE HIGHWAY AGENCY	649.2	3851.6	1.312	7.788
COUNTY HIGHWAY AGENCY	211.6	1240	0	0
TOWN OR TOWNSHIP HIGHWAY AGENCY	0	0	0	0
CITY OF MUNICIPAL HIGHWAY AGENCY	138.8	1092	0	0
STATE PARK, FOREST, OR RESERVATION AGENCY	0	0	0	0
LOCAL PARK, FOREST OR RESERVATION AGENCY	0	0	0	0
OTHER STATE AGENCY	0	0	0	0
OTHER LOCAL AGENCY	0	0	0	0
PRIVATE (OTHER THAN RAILROAD)	0	0	0	0

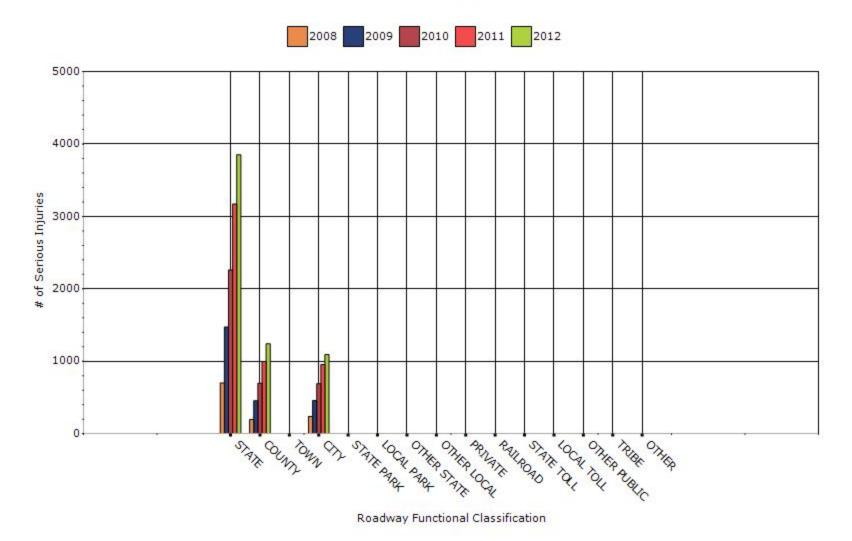
2013 Tennessee Highwa

RAILROAD	0	0	0	0
STATE TOLL AUTHORITY	0	0	0	0
LOCAL TOLL AUTHORITY	0	0	0	0
OTHER PUBLIC INSTRUMENTALITY (E.G. AIRPORT, SCHOOL, UNIVERSITY)	0	0	0	0
INDIAN TRIBE NATION	0	0	0	0
OTHER	0	0	0	0
OTHER	0	0	0	0

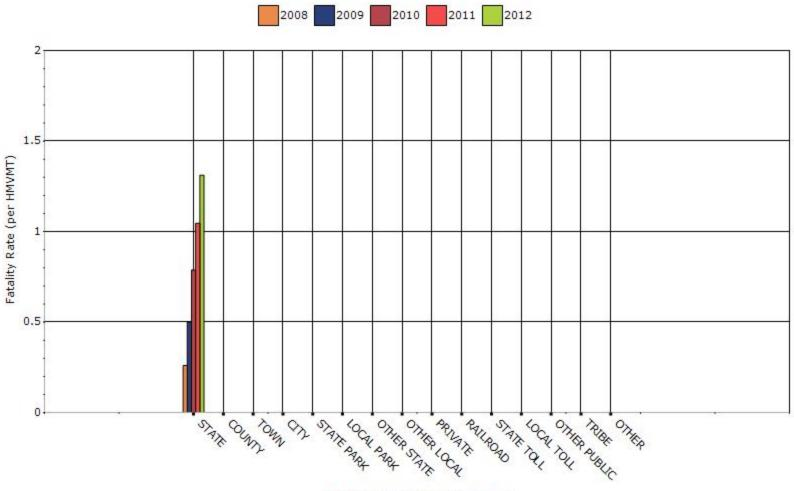
Number of Fatalities by Roadway Ownership



Number of Serious Injuries by Roadway Ownership

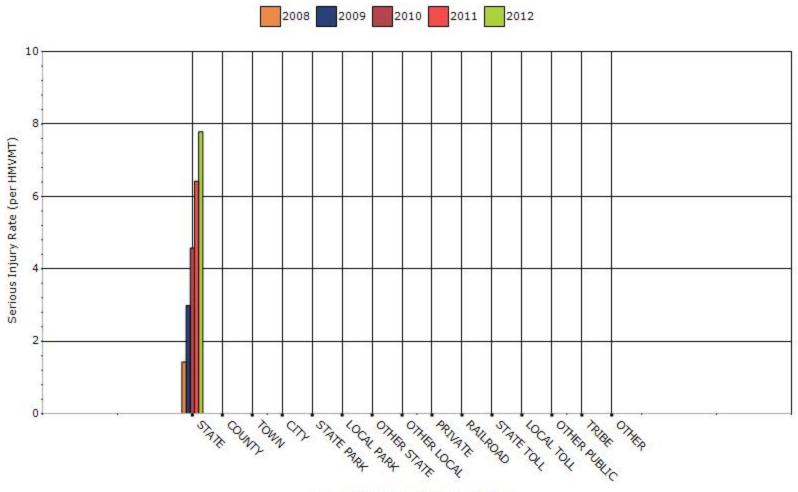


Fatality Rate by Roadway Ownership



Roadway Functional Classification

Serious Injury Rate by Roadway Ownership



Roadway Functional Classification

Some of the rates are left off because we don't have a good idea of the VMT for those systems. On the spreadsheet with Functional Class, the Rural Local and Urban Local was combined into the Other row. We really don't know if the local crashes are in Urban or Rural areas.

Describe any other aspects of the general highway safety trends on which you would like to elaborate.

None.

Application of Special Rules

Present the rate of traffic fatalities and serious injuries per capita for drivers and pedestrians over the age of 65.

Older Driver	2008	2009	2010	2011	2012
Performance Measures					
Fatality rate (per capita)	0.17	0.14	0.15	0.15	0.16
Serious injury rate (per capita)	0.44	0.5	0.51	0.64	0.61
Fatality and serious injury rate (per capita)	0.61	0.64	0.66	0.78	0.77

*Performance measure data is presented using a five-year rolling average.

Present the rate of traffic fatalities and serious injuries per capita for drivers and pedestrians over the age of 65.

Serious Injury Calculations:

TITAN database was queried for 2008-2012 traffic crashes for person types 01 (driver) and person type 05 (pedestrian), age equal to or greater than 65; and injury class code =03 (incapacitating injury). Count of drivers and pedestrians combined reflects seriously injured drivers and pedestrians involved in traffic crashes and constitute the *Numerator*.

Data for Tennessee population age 65 and over was sourced from US Census bureau of estimates for the respective years 2008-2012. The respective population estimates for convenience were calculated in thousands; i.e. 816.996, 837.344, 856.664, 877.625, and 918.507 for the respective years 2008-2012; and constitute the *Denominator*.

The Proportion; Numerator divided by Denominator yields the serious injury rate. For example for 2008; Serious injury rate (per capita) = 363/816.996; yielding serious injury rate of 0.4443 per thousand population. For 2009-2012; serious injury rates were calculated as 420/837.344, 434/856.664, 560/877.625 and 562/918.4507 for 2009-2012 respectively; with 2012* data being preliminary.

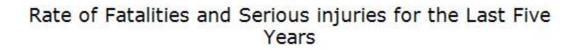
Fatal Injury Calculations:

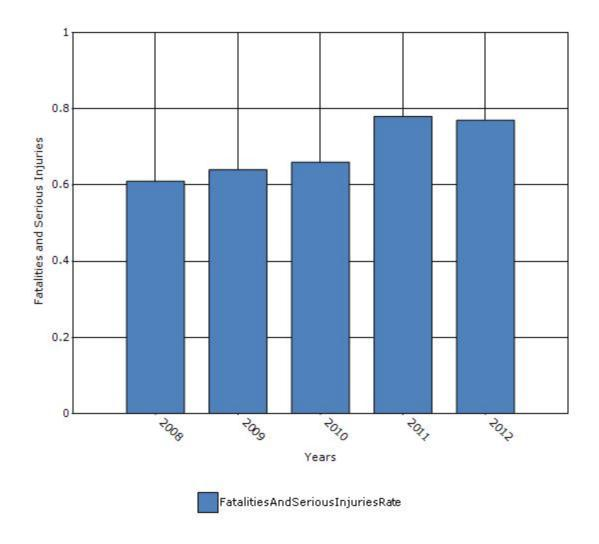
National Highway Traffic Safety Administration (NHTSA) is the source for Tennessee fatality numbers for 2008-2011 for drivers and pedestrians age 65 and over. Since 2012 information is not published yet by NHTSA; preliminary numbers from Tennessee Fatality and Analysis Reporting System (TNFARS) is the source for drivers and pedestrians age 65 and over killed in traffic crashes. The fatality numbers for drivers and pedestrians age 65 and over constitute the *Numerator*

Data for Tennessee population age 65 and over was sourced from US Census bureau of estimates for the respective years 2008-2012. The respective population estimates for convenience were calculated in thousands; i.e. 816.996, 837.344, 856.664, 877.625, and 918.507 for the respective years 2008-2012; and constitute the *Denominator*.

The Proportion; Numerator divided by Denominator yields the fatality rate. For example for 2008; fatality rate (per capita) = 135/816.996; yielding fatality rate of 0.1652 per thousand population. For 2009-2012; fatality rates were calculated as 115/837.344, 129/856.664, 128/877.625 and 145/918.4507 for 2009-2012 respectively; with 2012* data being preliminary.

Note: The above methodology calculates serious injury and fatality rates; combined for drivers and pedestrians age 65 and over also. The numerators are replaced with total for drivers and pedestrians with serious injuries and total for driver and pedestrian fatalities for respective years. However, the Denominators require no change and remain the same for the respective years.





Does the older driver special rule apply to your state?

No

Assessment of the Effectiveness of the Improvements (Program Evaluation)

What indicators of success can you use to demonstrate effectiveness and success in the Highway Safety Improvement Program?

None

Benefit/cost

Policy change

Other: Other-1Other: Other-Tennessee continues to track each safety related project to ensure timeliness delivery. Tennessee also conducts crash data investigations following a Road Safety audit for at least three years. This ensures that the low-cost safety countermeasures reduced the number and severity of the crashes

What significant programmatic changes have occurred since the last reporting period?

Shift Focus to Fatalities and Serious Injuries

Include Local Roads in Highway Safety Improvement Program

Organizational Changes

None

Other:

Briefly describe significant program changes that have occurred since the last reporting period.

None

SHSP Emphasis Areas

For each SHSP emphasis area that relates to the HSIP, present trends in emphasis area performance measures.

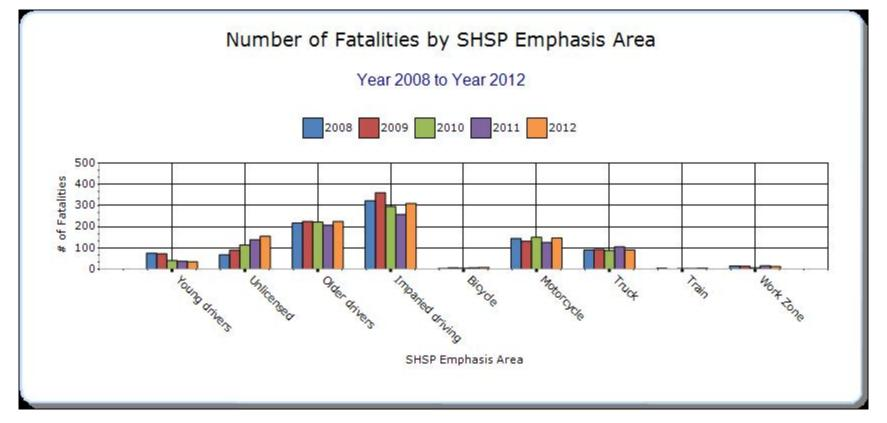
Year - 2012

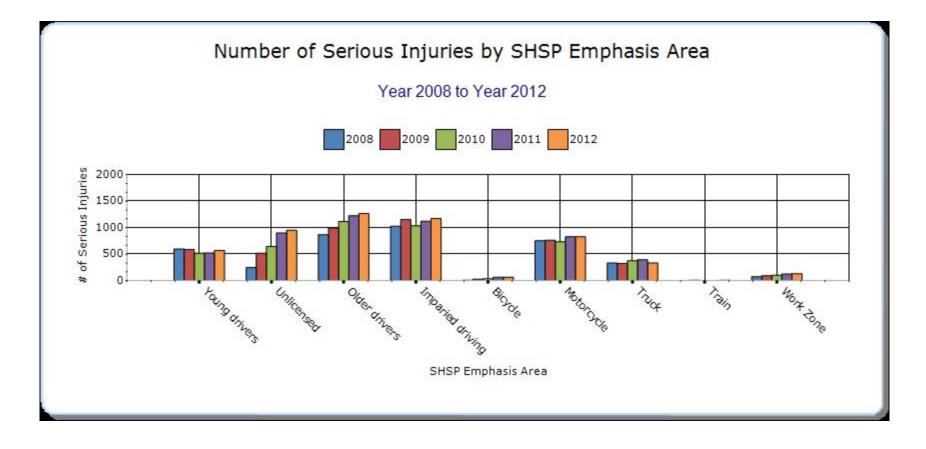
HSIP-related SHSP Emphasis Areas	Target Crash Type	Number of fatalities	Number of serious injuries	Fatality rate (per HMVMT)	Serious injury rate (per HMVMT)	Other- 1	Other- 2	Other- 3
Instituting graduated licensing for younger drivers	Teen driver crashes involving at least one driver age 15-17	35	570	0.05	0.8	0	0	0
Ensuring drivers are licensed and fully competent	Persons killed and seriously injured in crashes involving driver's license violations	155	949	0.22	1.33	0	0	0
Sustaining proficiency in older drivers	Senior driver crashes involving at least one driver age 65 plus	225	1265	0.32	1.78	0	0	0

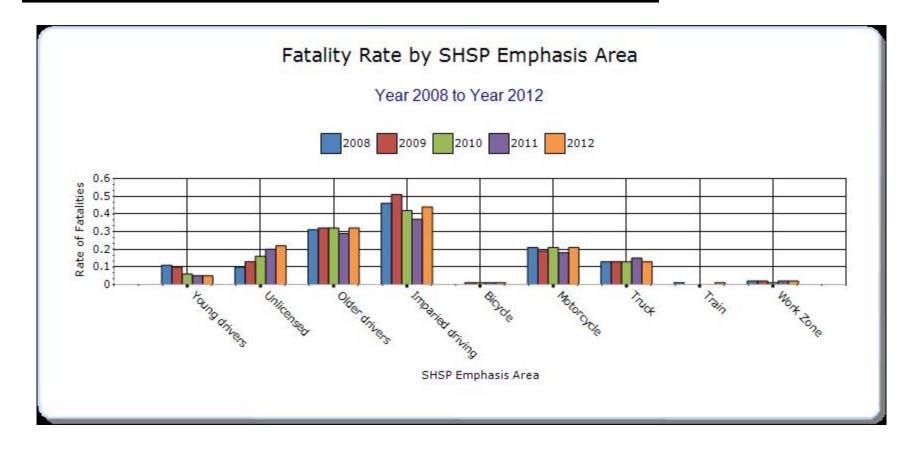
2013 Tennessee Highway Safety Improvement Program

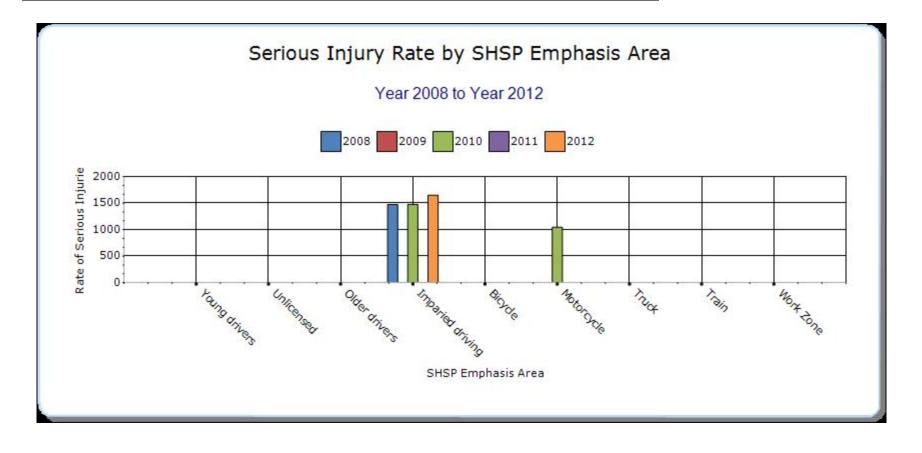
Reducing impaired driving	Alcohol impaired driving crashes involving at least one impaired driver	310	1173	0.44	1649	0	0	0
Ensuring safer bicycle travel	Pedalcycle crashes	8	64	0.01	0.09	0	0	0
Improving motorcycle safety and increasing motorcycle awareness	Motorcyclists Killed and Seriously Injured in crashes	147	826	0.21	1.16	0	0	0
Making truck travel safer	Cross median	90	333	0.13	0.48	0	0	0
Reducing vehicle-train crashes	Railway train crashes	4	7	0.01	0.01	0	0	0
Designing safer work zones	Persons killed and seriously injured in crashes in work zones	12	128	0.02	0.18	0	0	0









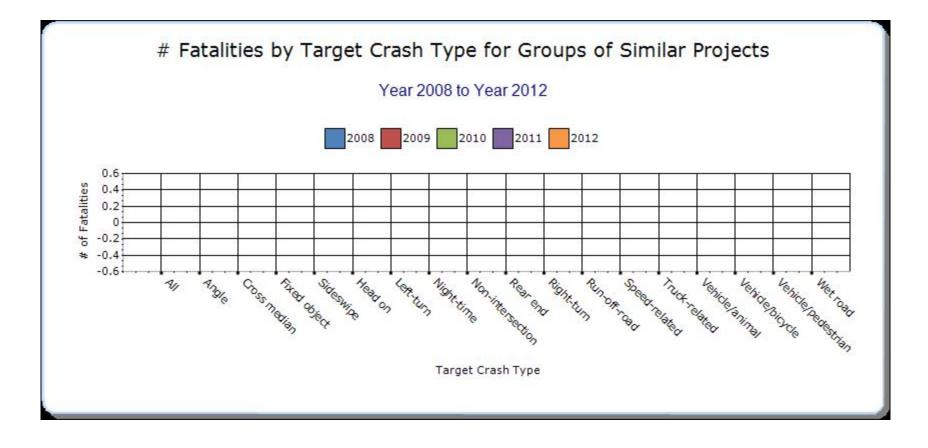


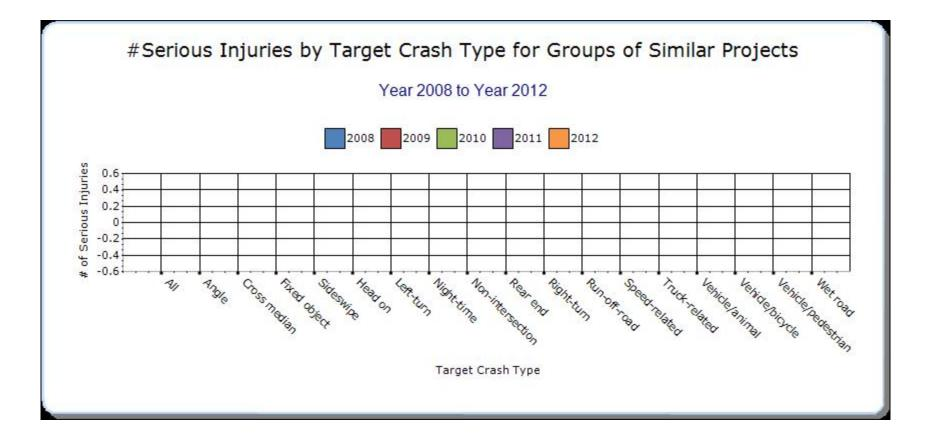
Groups of similar project types

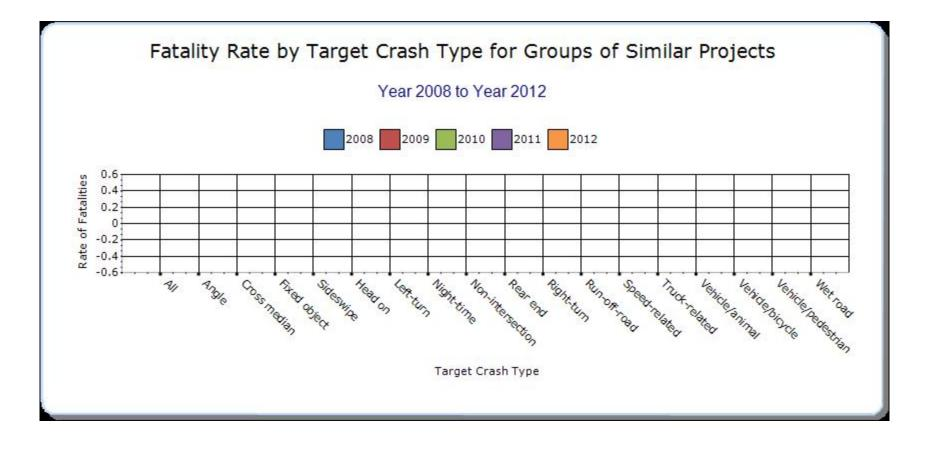
Present the overall effectiveness of groups of similar types of projects.

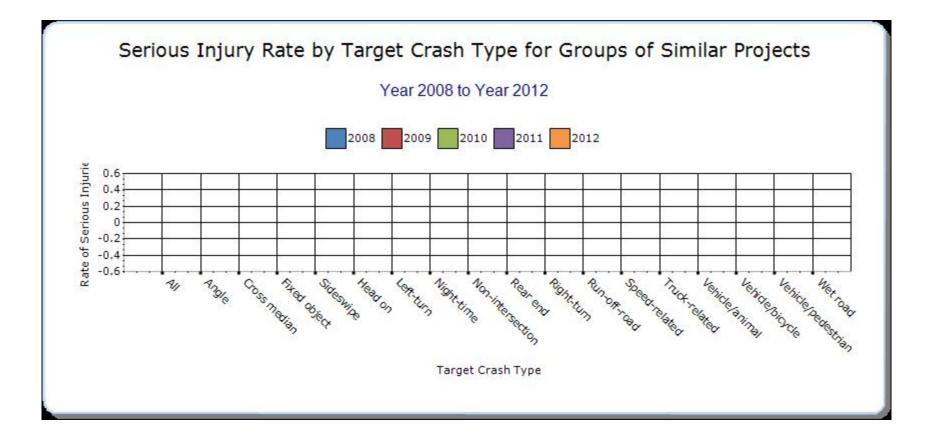
Year - 2012

HSIP Sub-program Types	Target Crash Type	Number of fatalities	Number of serious injuries	Fatality rate (per HMVMT)	Serious injury rate (per HMVMT)	Other- 1	Other- 2	Other- 3







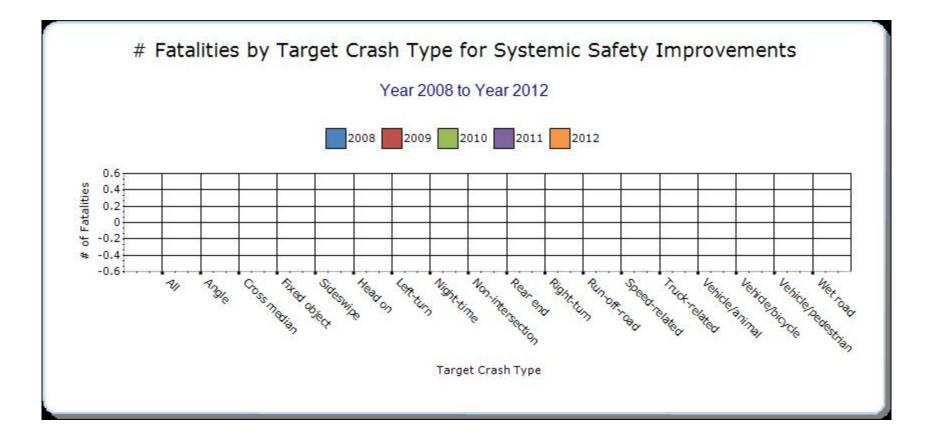


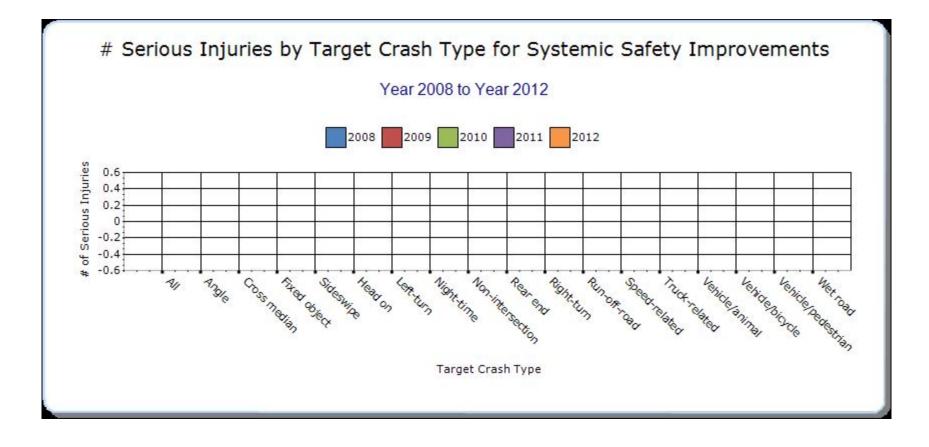
Systemic Treatments

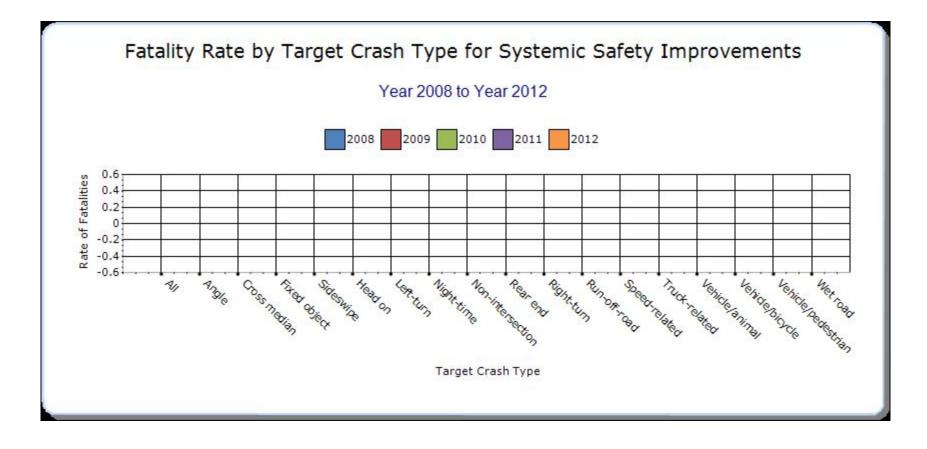
Present the overall effectiveness of systemic treatments..

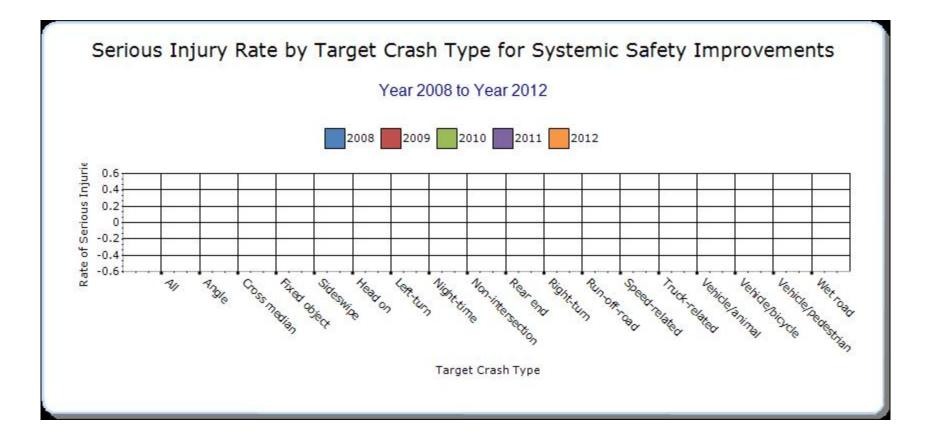
Year - 2012

Systemic improvement	Target Crash Type	Number of fatalities	Number of serious injuries	Fatality rate (per HMVMT)	Serious injury rate (per HMVMT)	Other- 1	Other- 2	Other- 3
		0	0	0	0	0	0	0









Describe any other aspects of the overall Highway Safety Improvement Program effectiveness on which you would like to elaborate.

No information is available at this time.

Location	Functional Class	Improveme nt Category	Improvement Type	Bef- Fata I	Bef- Seriou s Injury	Othe r		Bef- Tota I		Seriou s	Othe		Tota I	Evaluatio n Results (Benefit/ Cost Ratio)
Cheatham	Rural Minor Arterial	Roadway	Roadway widening - add lane(s) along segment	0	0	2	18	20	0	0	0	3	3	0
Bradley	Urban Principal Arterial - Other	Intersection traffic control	Intersection traffic control - other	0	0	11	22	33	0	0	7	19	26	
Bedford	Urban Principal Arterial - Other	Intersection geometry	Intersection geometrics - miscellaneous/other/unspecif ied	0	0	3	17	20	0	0	4	2	6	
Campbell	Rural Major Collector	Roadway	Roadway - other	0	0	2	9	11	0	0	3	11	14	
Davidson	Rural Minor Arterial	Intersection traffic control	Intersection traffic control - other	0	0	4	5	9	0	0	4	11	15	

2013 Tennessee Highw

Dickson/Williams on I-40 McMinn SR 30	Rural Principal Arterial - Interstate Urban	us	Cable Barrier Crosswalk	0	0	19	41	60	0	0	8		45	
	Principal Arterial - Other	us		U	C	-	12	1	U	0	-	12	÷ .	
Rutherford SR 266	Rural Major Collector	Roadway	Roadway - other	0	0	6	59	65	0	0	10	62	72	
Shelby SR 3	Urban Principal Arterial - Other	Miscellaneo us	Safety Improvements	0	0	3	17	20	0	0	3	9	12	
Shelby SR 176	Urban Principal Arterial - Other	Intersection traffic control	Intersection traffic control - other	0	0	6	59	65	0	0	10	62	72	
Greene SR 70	Rural Minor Arterial	Miscellaneo us	Intersection and Miscellaneous Safety Improvements	0	0	6	25	31	0	0	6	17	23	
Davidson I 40 Ramp	Rural Principal Arterial -	Miscellaneo us	Channelization & turn lanes	0	0	5	9	14	0	0	3	8	11	

	Interstate													
Monroe SR 33	Rural Principal Arterial - Other	Miscellaneo us	Channelization and turn lanes	0	0	8	22	30	0	0	0	5	5	
Roane	Rural Principal Arterial - Interstate	Miscellaneo us	Skid Resistant Resurface	1	0	31	35	67	1	0	9	44	54	
Sullivan SR 126	Urban Minor Arterial	Miscellaneo us	Intersection Improvements Turn Lanes	0	0	12	17	29	0	0	14	12	26	
Davidson SR 11	Urban Principal Arterial - Other Freeways and Expresswa ys	Roadway delineation	Roadway delineation - other	0	1	2	17	20	0	0	1	10	11	
Hickman SR 48	Rural Minor Arterial	Miscellaneo us	Turn Lanes and Signing	0	0	5	3	8	0	0	1	3	4	
Hickman SR 100	Rural Minor	Miscellaneo	Passing Lane	0	0	1	1	2	1	0	2	2	5	

2013 Tennessee Highway Safety Improvement Program

	Arterial	us												
		Miscellaneo us	Signing, Marking, Channelization, Turn Lane	1	2	20	26	49	2	3	14	52	71	

Optional Attachments

Sections

Files Attached

Glossary

5 year rolling average means the average of five individual, consecutive annual points of data (e.g. annual fatality rate).

Emphasis area means a highway safety priority in a State's SHSP, identified through a data-driven, collaborative process.

Highway safety improvement project means strategies, activities and projects on a public road that are consistent with a State strategic highway safety plan and corrects or improves a hazardous road location or feature or addresses a highway safety problem.

HMVMT means hundred million vehicle miles traveled.

Non-infrastructure projects are projects that do not result in construction. Examples of noninfrastructure projects include road safety audits, transportation safety planning activities, improvements in the collection and analysis of data, education and outreach, and enforcement activities.

Older driver special rule applies if traffic fatalities and serious injuries per capita for drivers and pedestrians over the age of 65 in a State increases during the most recent 2-year period for which data are available, as defined in the Older Driver and Pedestrian Special Rule Interim Guidance dated February 13, 2013.

Performance measure means indicators that enable decision-makers and other stakeholders to monitor changes in system condition and performance against established visions, goals, and objectives.

Programmed funds mean those funds that have been programmed in the Statewide Transportation Improvement Program (STIP) to be expended on highway safety improvement projects.

Roadway Functional Classification means the process by which streets and highways are grouped into classes, or systems, according to the character of service they are intended to provide.

Strategic Highway Safety Plan (SHSP) means a comprehensive, multi-disciplinary plan, based on safety data developed by a State Department of Transportation in accordance with 23 U.S.C. 148.

Systemic safety improvement means an improvement that is widely implemented based on high risk roadway features that are correlated with specific severe crash types.

Transfer means, in accordance with provisions of 23 U.S.C. 126, a State may transfer from an apportionment under section 104(b) not to exceed 50 percent of the amount apportioned for the fiscal year to any other apportionment of the State under that section.